

CITY OF SOUTH BEND REDEVELOPMENT COMMISSION

Pres/V-Pres **Redevelopment Commission Agenda Item** ATTEST: Secretary DATE: April 6, 2021 FROM: Santiago Garces, Executive Director Not Approved SUBJECT: Consent to I&M Easement - Fire Arts, Inc. Property SOUTH BEND REDEVELOPMENT COMMISSION Funding Source* (circle one) River West; River East; South Side; Douglas Road; West Washington; RDC General *Funds are subject to the City Controller's determination of availability; if funds are unavailable, as solely determined by the City Controller, then the authorization of the expenditure of such funds shall be void and of no effect. Purpose of Request: Consent to an easement for the benefit of AEP Indiana Michigan Transmission Company, Inc. at a portion of the Fire Arts, Inc. property located at 216 Sycamore on the northernmost edge of the property line. Specifics: We are requesting conditional approval of a consent to an easement through the

parking lot of property located at 216 Sycamore. The Commission transferred the property to Fire Arts, Inc. on January 3, 2012, keeping a reversionary interest through January 3, 2037. The property will revert to the Commission if the property is no longer used as a not-for-profit fine arts studio and gallery, and no portion of the property may be transferred during the reversionary period. In order to facilitate the I&M transmission line to the hydroelectric project being constructed by the University of Notre Dame and improve the reliability of the power grid by interconnecting two substations (Muessel and Colfax), I&M requested this easement. In consultation with the City's Planning and Engineering teams, we ask that the Commission consent to an easement of no greater than 20' from the northernmost boundary of the parking area behind the structure. We are waiting for a final survey drawing from I&M reflecting the 20' easement area in order to complete the document.

INTERNAL USE ONLY: Project ID: PROJ	<u>;</u>
Total Amount – New Project Budget Appropriation \$_	;
Total Amount – Existing Project Budget Change (increa	se or decrease) \$;
Funding Limits: Engineering: \$; Other Prof Serv Amt \$
Acquisition of Land/Bldg (circle one) Amt: \$; Street Const Amt \$; ; Other (specify) Amt \$
bulluling littly Attit 3, Sewers Attit 3	, Other (specify) Aint 3

State Parcel No. Ref.: 71-08-12-129-007.000-026

County Parcel No. Ref.: 018-5003-0048

CONSENT TO EASEMENT

This Consent to Easement ("Consent") is entered into as of the last date set forth below, by and between:

"AEP" AEP Indiana Michigan Transmission Company, Inc.

"City" The City of South Bend, for the Use and Benefit of its Department

of Redevelopment

RECITALS

- A. WHEREAS, Fire Arts, Inc. ("Fire Arts") is the owner of real property described in a certain Corporate Warranty Deed (the "Property"), said Corporate Warranty Deed dated January 3, 2012, and recorded on January 3, 2012 as Document Number 1200104 with the St. Joseph County Recorder (the "Deed");
- B. WHEREAS, the City has an interest in the Property pursuant to the covenants, conditions, and restrictions set forth in the Deed and a certain Purchase Agreement referenced and incorporated therein, dated August 26, 2009, and recorded on December 19, 2011 as Document Number 1133865 with the St. Joseph County Recorder (the "City's Interest");
- C. WHEREAS, AEP desires to acquire an easement on the Property, and AEP and the City acknowledge that Fire Arts desires to grant an easement to AEP;
- D. WHEREAS, the City desires to provide its written consent for Fire Arts to transfer and/or convey an easement to AEP.

CONSENT

The parties agree that the foregoing Recitals are material terms of this Consent and are expressly incorporated herein and further agree as follows:

1.0 Consent

In consideration of TEN DOLLARS (\$10.00) and other good and valuable consideration, the City hereby consents to the granting to AEP by Fire Arts of an easement to encumber the Property. The location, size, and specifications of such easement is attached hereto as Exhibit "A.".

2.0 Consent to be Recorded

AEP and the City agree that, upon execution, this Consent shall be recorded in the real property records of St. Joseph County, Indiana at AEP's sole cost and expense.

3.0 Waiver

The City does not waive any other rights or provide any consent to the reduction of its interest in the Property, except as expressly set forth herein.

Any remaining space on this page left intentionally blank. See next page for signatures.

CITY

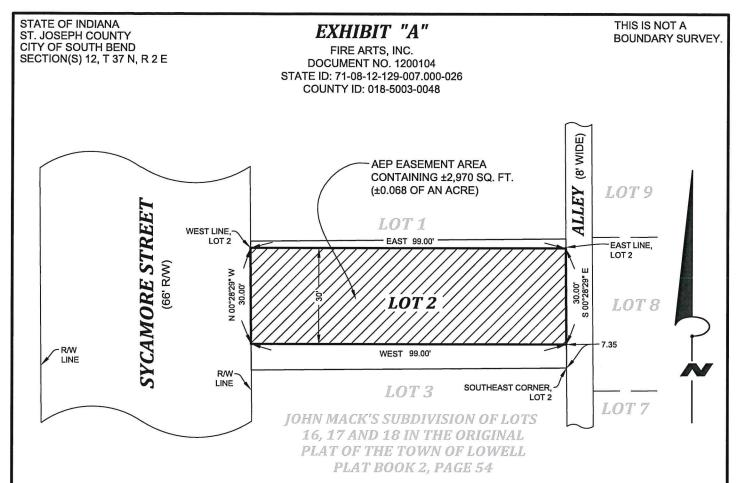
Date:						
	T	The City of South Bend, for the Use and				
		Benefit of its Department of Redevelopment, by the				
	S	South Bend Redevelopment Commission				
	Е	y:				
		,	Marcia I. Jones, President			
Attest:						
Quentin M. Phillips, Sec	cretary					
1,7	y and y					
State of Indiana	§					
	§					
County of St. Joseph	§					
2021 by Marcia I. Jones,	President and sion, as the go	l Que overn	me on this day of, entin M. Phillips, Secretary, of The South Bend ing body of the City of South Bend, Indiana orized so to do.,			
		N	otary Public			
		Pı	rint Name:			
			ly Commission Expires:			
		Ιa	am a resident of County,			
			cting in the County of,(State)			

		AEP
Date:		AFDI 1: M:1: T
	-	AEP Indiana Michigan Transmission Company, Inc.
		Ву:
		Its:
State of		
County of	§	
County of	§	
This instrument was ac 20 by	knowledged b	efore me on this day of, for and on behalf of AEP Indiana c.
Michigan Transmission	n Company, In	c.
		Notary Public
		Print Name:
		My Commission Expires:
		I am a resident of County,
		Acting in the County of,(State)

I affirm, under penalties for perjury, that I have taken reasonable care to redact each Social Security number in this document, unless required by law. <u>/s/ Calvert S. Miller</u>

This instrument prepared by Calvert S. Miller, CARSON LLP, 301 West Jefferson Blvd., Suite 200, Fort Wayne, IN 46802, for and on behalf of AEP Indiana Michigan Transmission Company, Inc., a unit of American Electric Power.

When recorded return to: American Electric Power - Transmission Right of Way, PO Box 60, Fort Wayne, IN 46801




EASEMENT DESCRIPTION

DATE CREATED: 01/23/2019

THAT PART OF LOT 2, "JOHN MACK'S SUBDIVISION OF LOTS 16, 17 AND 18 IN THE ORIGINAL PLAT OF THE TOWN OF LOWELL," BEING A SUBDIVISION IN THE NORTHWEST QUARTER OF SECTION 12, TOWNSHIP 37 NORTH, RANGE 2 EAST, CITY OF SOUTH BEND, ST. JOSEPH COUNTY, INDIANA, RECORDED IN PLAT BOOK 2, PAGE 54, IN THE OFFICE OF THE RECORDER OF ST. JOSEPH COUNTY, INDIANA, DESCRIBED AS: BEGINNING AT A POINT ON THE EAST LINE OF SAID LOT 2 THAT IS 7.35 FEET NORTH 00° 28' 29" WEST OF THE SOUTHEAST CORNER OF SAID LOT 2; THENCE WEST 99.00 FEET TO THE WEST LINE OF SAID LOT 2; THENCE NORTH 00° 28' 29" WEST ON SAID WEST LOT LINE 30.00 FEET; THENCE EAST 99.00 FEET TO SAID EAST LOT LINE; THENCE SOUTH 00° 28' 29" EAST ON SAID EAST LOT LINE 30.00 FEET TO THE POINT OF BEGINNING.

BEARINGS ARE BASED ON THE INDIANA STATE PLANE COORDINATE SYSTEM, EAST ZONE, U.S. SURVEY FEET.



REVISIONS: 08/21/2020

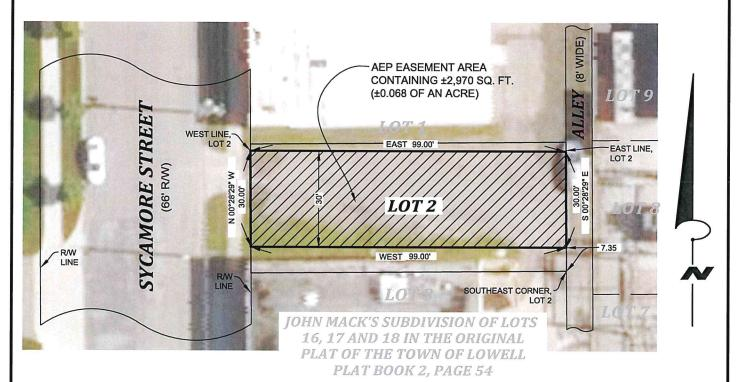
269-927-0100

STATE OF INDIANA ST. JOSEPH COUNTY CITY OF SOUTH BEND SECTION(S) 12, T 37 N, R 2 E

EXHIBIT "A"

THIS IS NOT A BOUNDARY SURVEY.

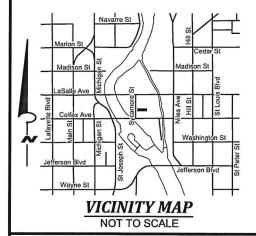
FIRE ARTS, INC.
DOCUMENT NO. 1200104
STATE ID: 71-08-12-129-007.000-026
COUNTY ID: 018-5003-0048




EASEMENT DESCRIPTION

THAT PART OF LOT 2, "JOHN MACK'S SUBDIVISION OF LOTS 16, 17 AND 18 IN THE ORIGINAL PLAT OF THE TOWN OF LOWELL," BEING A SUBDIVISION IN THE NORTHWEST QUARTER OF SECTION 12, TOWNSHIP 37 NORTH, RANGE 2 EAST, CITY OF SOUTH BEND, ST. JOSEPH COUNTY, INDIANA, RECORDED IN PLAT BOOK 2, PAGE 54, IN THE OFFICE OF THE RECORDER OF ST. JOSEPH COUNTY, INDIANA, DESCRIBED AS: BEGINNING AT A POINT ON THE EAST LINE OF SAID LOT 2 THAT IS 7.35 FEET NORTH 00° 28' 29" WEST OF THE SOUTHEAST CORNER OF SAID LOT 2; THENCE WEST 99.00 FEET TO THE WEST LINE OF SAID LOT 2; THENCE NORTH 00° 28' 29" WEST ON SAID WEST LOT LINE 30.00 FEET; THENCE EAST 99.00 FEET TO SAID EAST LOT LINE; THENCE SOUTH 00° 28' 29" EAST ON SAID EAST LOT LINE 30.00 FEET TO THE POINT OF BEGINNING.

BEARINGS ARE BASED ON THE INDIANA STATE PLANE COORDINATE SYSTEM, EAST ZONE, U.S. SURVEY FEET.





BRIAN P. LIEBERG LS-20800148 DATE

MUESSEL - COLFAX 69kV		INDIANA STATE PLANE COORDINATE SYSTEM (EAST ZONE) U.S. SURVEY FEET		
AEP INDIANA MICHIGAN TR	ANSMISSION COMPANY, INC.	DRAWN BY: BKG	CHECKED BY:	
LINE: TLN385:94179	WO: 42618915-03	SCALE: 1" = 30'	EXHIBIT "A" PREPARED BY: WIGHTMAN 2303 PIPESTONE ROAD BENTON HARBOR, MI 49022 269-927-0100	
EASEMENT: 69	MAP NO:	W&A JOB#: 180272		
DATE CREATED: 01/23/2019		REVISIONS: 08/21/2020		