

County-City Building 227 W. Jefferson Blvd. 1400S South Bend, IN 46601 (574) 235-7627 www.southbendin.gov/zoning

AGENDA

Monday, April 18, 2022 - 4:00 P.M.

County-City Building Fourth-Floor Council Chambers

www.tinyurl.com/southbendplancommission

PUBLIC HEARING:

A. REZONINGS

1. **Location:** 2413 PRAIRIE AVE PC#0091-22

Petitioner: HOMELAND VILLIAGE LLC

Requested Action:

Rezoning: From S1 Suburban Neighborhood 1 to C Commercial

2. **Location:** 3400 NORTHSIDE BLVD PC#0095-22

Petitioner: THE RIVER GARDENS LLC

Requested Action: Terminate Written Commitments associated with the original

rezoning in 2007

B. MAJOR SUBDIVISIONS - None for consideration

C. <u>TEXT AMENDMENTS</u> - None for consideration

D. DEVELOPMENT PLANS

1. RESOLUTION OF THE SOUTH BEND PLAN COMMISSION APPROVING A RESOLUTION OF THE SOUTH BEND REDEVELOPMENT COMMISSION TO AMEND THE BOUNDARIES OF THE RIVER EAST DEVELOPMENT AREA AND APPROVING THE AMENDED AND RESTATED DEVELOPMENT PLAN FOR THE RIVER EAST DEVELOPMENT AREA PC#0096-22

ITEMS NOT REQUIRING A PUBLIC HEARING:

- A. MINOR SUBDIVISIONS None for consideration
- B. OTHER BUSINESS -
 - 1. Initiate Text Amendment Use Table Update
- C. FINDINGS OF FACT March 21, 2022
- D. <u>UPDATES FROM STAFF</u>
- E. MINUTES March 21, 2022
- F. ADJOURNMENT

Property Information

Location: 2413 PRAIRIE AVE

Owner: HOMELAND VILLIAGE LLC

Requested Action

Rezone from S1 Suburban Neighborhood 1 to C Commercial

Project Summary

The project will consist of the rezoning of six lots from S1 Suburban Neighborhood 1 to C Commercial for the establishment of a Convenience Store / Filling Station.

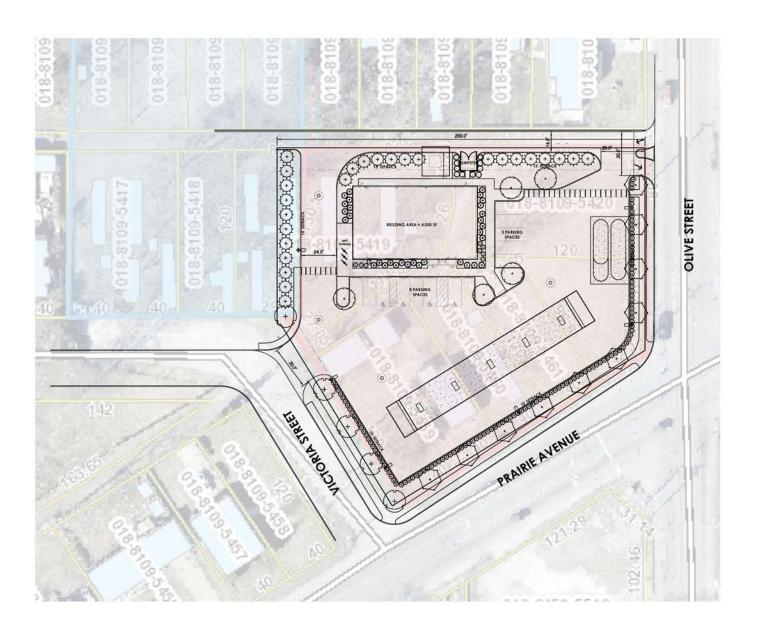
Location Map



Recommendation

Staff Recommendation: Based on the information available prior to the public hearing, the staff recommends the Plan Commission send the rezoning petition to the Common Council with a favorable recommendation.

Proposed Site Plan



Site & Context

Land Uses and Zoning:

On site: On site is currently a single dwelling unit and multiple vacant lots.

North: To the north, across an alley, are single unit dwellings zoned S1 Suburban

Neighborhood 1.

East: To the east, across Olive Street, is a restaurant zoned NC Neighborhood Center.

South: To the south, across Prairie Ave, is a vacant lot zoned C Commercial.

West: To the west, across Victoria Street, is a single unit dwelling zoned S1 Suburban

Neighborhood 1.

District Intent:

The C District is established to provide a location for medium- to high-intensity commercial uses that are auto-oriented, typically located along major corridors at the fringe of the City or as small groupings located outside of neighborhood centers.

Site Plan Description:

The site plan shows the construction of a new gas station and convenience store located in the northwestern portion of the site with the gas canopies along Prairie Avenue. The site plan demonstrates the vacation of the alley which currently runs through the property.

Zoning and Land Use History and Trends:

The far south western portion of the city was developed slowly during the middle of the 20th Century with small suburban ranch homes and small scale commercial along Prairie. With the construction and expansion of the Four Winds Casino in the past decade, there has been an increase in small commercial activity along Prairie.

Traffic and Transportation Considerations:

Prairie avenue is a two lane State-Highway with no on-street parking. Olive Street is a two lane street with no on-street parking. Victoria Street is rural in nature and will require being upgraded to current engineering standards.

Agency Comments

Agency Comments:

Victoria Street will need to be improved to commercial standards for the full width of the road and the depth of the lot. The access point will be limited to a right-in-right-out turning movement. A traffic impact study or other information may be needed prior to the approval of any construction plans.

Staff Comments:

Commercial activity along the lot may be beneficial to the surrounding neighborhood if developed in a manner compatible with the other small scale commercial properties nearby. While staff does not normally support the demolition of residential structures for commercial growth, this home faces a highly traveled State highway across from commercially zoned properties. Ensuring the property does not encroach into an established residential neighborhood is critical.

Criteria for Decision Making

Rezoning

Per State Law, the Plan Commission and Common Council shall pay reasonable regard to:

1. Comprehensive Plan:

Policy Plan:

The petition with City Plan, South Bend Comprehensive Plan (2006), Objective LU 2.2 Pursue a mix of land uses along major corridors and other locations identified on the Future Land Use Map.

Land Use Plan:

The future land use plan identifies this area as low density residential.

Plan Implementation/Other Plans:

The neighborhood and City Planning Staff are in an ongoing planning process for the greater Rum Village Neighborhood. The planning process has identified the desire for an increased commercial presence along Prairie Avenue if well designed and integrated into the surrounding areas.

2. Current Conditions and Character:

The current character of the area is small scale suburban commercial properties and small single family homes.

3. Most Desirable Use:

The most desirable use for the land would be commercial uses which fit into the small scale suburban character of the surrounding area.

4. Conservation of Property Values:

With proper buffering and design, the proposed development should not have significant impact on surrounding property values.

5. Responsible Development and Growth:

It is responsible development and growth to allow for the limited commercial development close to a major thoroughfare.

Analysis & Recommendation

Commitments: There are no commitments proposed at this time.

Analysis: Rezoning the property to C Commercial will allow for commercial growth along Prairie Avenue. The intersection of two major corridors – Olive and Prairie – make this a logical node for commercial activity. Provided the site meets all the proper buffering and improvements required for commercial development, the impact should be minimized as much as possible. Ensuring the property does not encroach into an established residential neighborhood is critical. In recent planning process (fall of 2021), the neighborhood has indicated a desire for commercial uses that are compatible with the surrounding neighborhood without negatively impacting property values.

Recommendation: Based on the information available prior to the public hearing, the staff recommends the Plan Commission send the rezoning petition to the Common Council with a favorable recommendation.

Property Information

Location: 3400 NORTHSIDE BLVD
Owner: THE RIVER GARDENS LLC

Requested Action

Request to terminate written commitments associated with the original rezoning in 2007

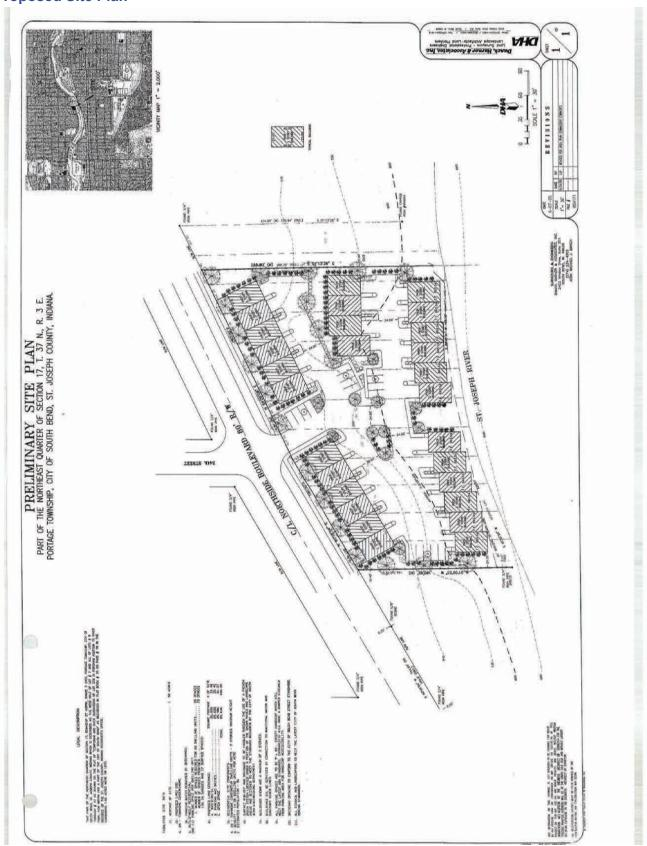
Location Map



Recommendation

Staff Recommendation: Based on the information available prior to the public hearing, the staff recommends the Commission modify the written commitments as follows: 1) A 10' minimum side setback shall be required on the east and west property lines; 2) Apartment House and Stacked Flat Building Types shall not be permitted, 3) The developer/owner will install a 6 foot high opaque fence along the East and West property lines of the project site in the area where the buildings and pavement are proposed to be located to screen them from the adjacent properties; and 4) All buildings shall be limited to 2.5 stories and 35' in height.

Proposed Site Plan



Site & Context

Land Uses and Zoning:

On site: Is a vacant wooded lot zoned U3 Urban Neighborhood 3

North: To the north, across Northside Blvd, are single family homes zoned U1 Urban

Neighborhood 1

East: To the east is a single family home zoned U1 Urban Neighborhood 1

South: To the south is the St. Joseph River

West: To the west is a single family home zoned U1 Urban Neighborhood 1

Zoning and Land Use History and Trends:

The property was rezoned in 2007 to allow for townhome style development. The following written commitments were included as conditions to the rezoning:

- I). That the Single-family attached homes fronting along Northside Blvd. will be setback a minimum distance of 50 feet from the Centerline of the Right-of-way of Northside Blvd.;
- 2). That as shown on the Preliminary site plan which is attached for reference, there shall be a minimum side-yard setback along the East and West project property lines to the North tier of Single-family attached buildings of at least 22 feet;
- 3). That as shown on the Preliminary site plan which is attached for reference, there shall be a minimum side-yard setback along the East and West project property lines to the South tier of Single-family attached buildings of at least 12 feet;
- 4). That the developer/owner will plant evergreen trees of at least a height of 15 feet along the East and West property lines of the project site in the area where the Buildings and pavement are proposed to be located to screen them from the adjacent properties;
- 5). That the developer/owner will install a 6 foot high opaque fence along the East and West property lines of the project site in the area where the Buildings and pavement are proposed to be located to screen them from the adjacent properties:
- 6). That this single-family attached home project will be a gated Community with a 4 foot high ornamental fence running along the Northside Blvd. frontage of the project site as allowed by the Zoning Ordinance of the City of South Bend;
- 7). The maximum height of the single-family attached homes shall not exceed 30 feet;
- 8). The maximum number of single-family attached homes built on the project site shall be limited to 24 dwelling units.

The site has gone undeveloped since the rezoning in 2007. In the replacement zoning map that took affect on January 1, 2020, the property was designated as U3 Urban Neighborhood 3. The written commitments remain with the property until such time as they are amended or terminated. The property owner is requesting the written commitments be terminated. The development standards in the current Ordinance, including the requirements of the U3 Urban Neighborhood 3 District and the Building Standards, would apply to the site.

Agency Comments

Staff Comments:

In order to be consistent with the original intent of the property and the basis by which the original rezoning was approved, the staff suggests the commitments get modified as follows:

- 1) A 10' minimum side setback shall be required on the east and west property lines.
- 2) Apartment House and Stacked Flat Building Types shall not be permitted.

- 3) The developer/owner will install a 6 foot high opaque fence along the East and West property lines of the project site in the area where the buildings and pavement are proposed to be located to screen them from the adjacent properties.
- 4) All buildings shall be limited to 2.5 stories and 35' in height The site will be required to meet all other development standards for the site, including tree preservation, minimum setbacks, building standards, etc.

Analysis & Recommendation

Analysis: The homogeneous nature of the proposed building types limits the overall appeal of the project. One building type repeated over and over does not cater to a broader potential market of home owners or address urban design issues that could make the project safer and more attractive which would contribute to the long term value of the homes of this unique property. However, the property as a whole is well suited for medium density housing. Modifying the written commitments to allow for additional site options and layout could further the development of the site and allow for construction of a medium density development adjacent to the river amenity.

Recommendation: Based on the information available prior to the public hearing, the staff recommends the Commission modify the written commitments as follows: 1) A 10' minimum side setback shall be required on the east and west property lines; 2) Apartment House and Stacked Flat Building Types shall not be permitted, 3) The developer/owner will install a 6 foot high opaque fence along the East and West property lines of the project site in the area where the buildings and pavement are proposed to be located to screen them from the adjacent properties; and 4) All buildings shall be limited to 2.5 stories and 35' in height.

Requested Action

RESOLUTION OF THE SOUTH BEND PLAN COMMISSION APPROVING A RESOLUTION OF THE SOUTH BEND REDEVELOPMENT COMMISSION TO AMEND THE BOUNDARIES OF THE RIVER EAST DEVELOPMENT AREA AND APPROVING THE AMENDED AND RESTATED DEVELOPMENT PLAN FOR THE RIVER EAST DEVELOPMENT AREA

Project Summary

On April 14, 2022, the South Bend Redevelopment Commission approved and adopted its Resolution No. 3548 entitled "Resolution of the South Bend Redevelopment Commission Amending the Boundaries of the River East Development Area and the River East Development Area Allocation Area No. 1, Amending and Restating the Development Plan for Said Area and Regarding Related Matters".

The current resolution incorporates the following ammendments:

- Tax Increment Financing Expansion
- Adding Certain parcels of property to the River East Area property acquisition list
- Approve an ammended and restated development plan for the River East Area

The River East Development Area has seen significant investment in the past ten years. These new investments provide opportunities to make sure the growth in the Rive East Area is equitable and well distributed.

The Northeast Neighborhood has also been in the process over the past year of developing a new neighborhood plan for the area which has identified key areas of concerns and prospects for the area. To both capture the value of new investments and make sure the added revenue is invested into the neighborhood as identified in the neighborhood plan, these amendments will help to permit the Redevelopment Commission to proceed with the redevelopment and economic development of the River East Area.

Recommendation

Staff Recommendation:

Based on the information available prior to the public hearing, the staff recommends the Commission approve the resolution.

RESOLUTION NO.	
----------------	--

RESOLUTION OF THE SOUTH BEND PLAN COMMISSION APPROVING A RESOLUTION OF THE SOUTH BEND REDEVELOPMENT COMMISSION TO AMEND THE BOUNDARIES OF THE RIVER EAST DEVELOPMENT AREA AND APPROVING THE AMENDED AND RESTATED DEVELOPMENT PLAN FOR THE RIVER EAST DEVELOPMENT AREA

WHEREAS, the South Bend Area Plan Commission (the "Area Plan Commission"), is the body charged with the duty of developing a general plan of development for the City of South Bend, Indiana (the "City"); and

WHEREAS, the South Bend Redevelopment Commission (the "Commission"), the governing body of the South Bend Department of Redevelopment (the "Department") on April 14, 2022, approved and adopted its Resolution No. 3548 entitled "Resolution of the South Bend Redevelopment Commission Amending the Boundaries of the River East Development Area and the River East Development Area Allocation Area No. 1, Amending and Restating the Development Plan for Said Area and Regarding Related Matters" (the "River East Declaratory Resolution"); and

WHEREAS, the River East Declaratory Resolution (i) designated and declared certain areas within the City to be redevelopment areas and an allocation area for purposes of tax increment financing to expand the existing River East Development Area; (ii) added certain parcels of property to the River East Area property acquisition list; and (iii) approved an amended and restated development plan for the River East Area (the "River East Plan"); and

WHEREAS, the Plan Commission desires to approve the River East Declaratory Resolution (the "Declaratory Resolution") and the River East Plan; and

WHEREAS, the Commission has submitted the Declaratory Resolution and the River East Plan to the Plan Commission for approval pursuant to the provision of Indiana Code 36-7-14, as amended (the "Act"), which Declaratory Resolution and River East Plan are attached hereto and made a part hereof; and

WHEREAS, pursuant to the provisions of the Act, the Plan Commission desires to issue its written order approving the Declaratory Resolution and the River East Plan;

NOW, THEREFORE BE IT RESOLVED by the South Bend Plan Commission, as follows:

- 1. The Declaratory Resolution and the River East Plan conform to the plan of the development of the City.
 - 2. The River East Plan is in all respects approved, ratified and confirmed.

3. The River East Declaratory Resolution (i) designating and declaring certa itory to expand the existing River East Area; (ii) adding certain property to the River East uisition list; and (iii) approving the River East Plan is in all respects approved, ratified artified.	ast
4. This Resolution hereby constitutes the written order of the Area Planumission approving the Declaratory Resolution and the River East Plan pursuant to Indian de 36-7-14-16.	
5. The Secretary of the Plan Commission is hereby directed to file copies Declaratory Resolution and the River East Plan with the minutes of this public meeting.	of
PASSED, ISSUED AND APPROVED by the South Bend Plan Commission this day of April, 2022.	S
SOUTH BEND PLAN COMMISSION	
President	
Trestdent	
TEST:	
retary	

RIVER EAST DEVELOPMENT AREA PLAN

CITY OF SOUTH BEND 2019

Table of Contents

Purpose	2
History of River East Development Area	2
Location of River East Development Area	2
Development Area Activities	2
Goals / Objectives	3
Tax Increment Financing ("TIF") District	5
Statutory Findings	5
Acquisition of Real Property in the River East Development Area	6
Procedure for Amendment of the River East Development Area Plan	6
APPENDIX	7
Appendix A – MAP OF DEVELOPMENT AREA BOUNDARY	8
Appendix B – LEGAL DESCRIPTION	
Appendix C - LIST OF PARCELS ADDED TO THE ACQUISITION LIST	9
Appendix D – DEVELOPMENT AREA PLAN DOCUMENTS	28

Purpose

The purpose of the River East Development Area Plan is as follows:

- To provide a broad vision and strategy for the economic and physical revitalization of the River East Development Area, and
- To establish a framework for ongoing collaborative planning efforts involving residents and other property owners, business owners, civic associations, institutional partners, and local government.
- To promote high quality, impactful projects consistent with best practice planning principles.

History of River East Development Area

The South Bend Redevelopment Commission designated the East Bank Development Area in 1980 [Declaratory Resolution No. 626 and Confirming Resolution No. 630]. This development area was merged with the Central Downtown Urban Renewal Area and the Monroe Sample Development Area [Declaratory Resolution No. 727 and Confirming Resolution No. 729] in 1985 to create the South Bend Central Development Area. The Northeast Neighborhood Development Area was created in 2003 [Declaratory Resolution No. 2016 and Confirming Resolution No. 2021] In 2014, the portion of the South Bend Central Development Area located east of the St. Joseph River was merged with the Northeast Neighborhood Development Area and was expanded southeast along the river to the Farmers Market area to create the River East Development Area. [Declaratory Resolution No. 3228 and Confirming Resolution No. 3255]

Location of River East Development Area

The River East Development Area includes all or most of the Northeast, East Bank, and Howard Park neighborhoods and the Farmers Market area. The development area boundary is more specifically represented by the boundary map in Appendix A and in the legal description found in Appendix B.

Development Area Activities

The goals and objectives for the River East Development Area will be accomplished through a combination of public and private actions. Public actions may be any redevelopment activities permitted by state law, including, but not limited to, the following:

- 1. Provision for public works improvements to infrastructure, such as streets and roads, sidewalks, curbs, water mains, storm drains, sewers and other utilities, lighting, traffic controls, and landscaping of public spaces and rights-of-way;
- 2. Vacation and dedication of public rights-of-way;
- 3. Provision for other public facilities and improvements such as: fire stations, public safety, public educational facilities, and parks;
- 4. Property acquisition and the assemblage of properties for the siting of new development;
- 5. Relocation of individuals, households, or businesses;
- 6. Disposition of assembled sites, rehabilitated structures, and other properties;
- 7. Rehabilitation or demolition of built structures;

- 8. Environmental study and remediation of properties;
- 9. Pre-development activities, such as engineering, architectural work, planning, professional services, traffic analysis, market area analysis, marketing, program development, title, survey, appraisal, and legal work; or
- 10. Any other activity pertaining to planning and implementing the River East Development Plan.

Activities, as well as goals and objectives, may be further detailed in adopted neighborhood and master plans for areas within the River East Development Area. These plan documents are listed in Appendix D.

The following are the goals and objectives for the River East Development Area:

Goals / Objectives

- 1. Land Use and Growth: Encourage sustainable growth that preserves and enhances the character of the City of South Bend (the "City") and ensures compatibility of land uses in the community.
 - a. Support the use and redevelopment of land in accordance with established plans.
 - b. Prioritize development in established areas over development at the edge of the city.
 - c. Promote high quality neighborhoods, especially those that offer neighborhood-scale commercial services, employment opportunities, and community spaces.
 - d. Foster urban density, including among residential uses.
 - e. Support mixed-use development, especially when concentrated downtown or in neighborhood centers.
 - f. Facilitate the creation of development sites.
 - g. Promote projects that best maximize the assessed value of the property.
 - h. Reinforce connectivity between University of Notre Dame and East Bank / Downtown South Bend
- 2. *Transportation*: Provide a balanced transportation system that is integrated locally and regionally and employs Complete Streets principles.
 - a. Design a transportation network for all users that supports access, mobility, and health by providing streets that are safe, convenient, accessible, and attractive.
 - b. Provide a transportation system that improves mobility, especially by connecting residents to centers of commerce, employment, and recreation.
 - c. Partner with businesses, private developers, institutions, and other governmental agencies to develop transportation facilities that provide better access within and beyond the City's borders connecting to other regional metropolitan areas.

- 3. Public Infrastructure and Facilities: Provide efficient and progressive public infrastructure and facilities that accommodate future growth and meet the community's changing needs.
 - a. Construct and plan for the long-term maintenance of street, streetscape, parking, utility, and other basic infrastructure improvements that stimulate private development, especially in already established areas of the City.
 - b. Support the development of conventional and emerging technology-based infrastructure, particularly in ways that maximize aesthetics and mitigate any negative impacts.
 - c. Provide well maintained parks, trails, and other recreational and cultural facilities that are easily accessible to the community.
 - d. Provide municipal buildings and facilities necessary to serve the community.
- 4. *Housing*: Achieve a thriving housing market within the City that offers appealing neighborhoods with diverse housing choices.
 - a. Encourage housing options for all household types, abilities, age groups, and income levels.
 - b. Facilitate a full range of housing types, varying in size, arrangement, style, and amenity.
 - c. Support the renovation of existing housing stock to meet the community's housing needs.
 - d. Promote the development of workforce housing.
- 5. *Economic Development*: Promote a healthy, diversified, and inclusive economy that fosters a competitive business environment and offers opportunities for employment and entrepreneurship.
 - a. Stimulate the creation, retention, and expansion of business, particularly in expanding and export industries.
 - b. Market the City to businesses and developers through a deliberate strategy.
 - c. Encourage economic opportunities in geographies across the City.
 - d. Encourage the use of arts and culture as an economic generator.
 - e. Protect and increase the personal and real property tax base of the area.
- 6. Sustainability and Environmental Management: Promote sustainable environmental management that enhances the quality of air, water, and land resources, and preserves the St. Joseph River as an irreplaceable resource.
 - a. Utilize principles of sustainable design, development, and practice.
 - b. Facilitate the productive reuse of brownfield properties.
 - c. Expand the role of the St. Joseph River and other waterways as centers for recreation and natural habitat.
 - d. Encourage the preservation and expansion of the urban tree canopy.
 - e. Support the development of projects that promote the health of city residents.

- 7. *Placemaking and the Built Environment*: Promote an attractive public realm that preserves and enhances the City's history and built environment.
 - a. Support walkable urban development.
 - b. Encourage urban design that creates or enhances a sense of place, provides vibrancy, incorporates arts and culture, and fosters safety.
 - c. Integrate parks and trails into the city using urban design principles.
 - d. Prioritize projects that preserve and rehabilitate existing buildings over ones of new construction.
 - e. Support development that is context sensitive and conserves the historical, architectural, and social fabric of the City.
- 8. *Education & Training*: Provide educational and training opportunities that support people of all ages to participate successfully in the economy.
 - a. Ensure a strong match between job skills among the population and present and future needs of employers.
 - b. Partner with organizations and institutions to enhance educational opportunities for youth from early childhood, pre-K to Grade 12, post-secondary and higher education.
 - c. Partner with organizations that offer internships, co-ops, apprenticeships, continuing education, lifelong learning, and other job training programs.

Tax Increment Financing ("TIF") District

The South Bend Redevelopment Commission may implement the use of TIF within a redevelopment area pursuant to state law (I.C. 36-7-14).

TIF districts target blighted areas in order to transform them into viable areas making the community more appealing and attractive for economic development, which creates a better quality of life for the districts' residents. TIF districts are powerful and effective tools that may provide financing for infrastructure improvements within redevelopment projects which may, in turn, entice market dollars back into abandoned and dilapidated areas. The lifespan of a TIF district varies based upon the time of its creation.

TIF creates revenues for improvements without raising taxes, offers incentives for businesses and developers, and builds communities. TIF works by capturing additional property tax revenue due to the revitalization of a designated area. The assessment rate of the year in which the TIF is established is used as the base year, and tax revenues generated due to the increase in assessment over the base year assessment of properties within the TIF district are set aside for use in that TIF district. Thus, no new taxes or increases in tax rates occur, rather TIF funds are generated when property values improve due to the overall improvement of the TIF district.

Statutory Findings

The River East Development Area Plan meets the following required findings by the Redevelopment Commission pursuant to State Law (36-7-14-15(a)):

- 1. The River East Development Area is an area in the territory under its jurisdiction and is an area needing redevelopment;
- 2. The conditions described in state law (I.C. 36-7-1-3) cannot be corrected in the River East Development Area by regulatory processes or the ordinary operations of private enterprise without resorting to state law (I.C. 36-7-14);
- 3. The public health and welfare will be benefitted by the amendment of the resolution or plan, or both, for the River East Development Area; and
- 4. The amendment is reasonable and appropriate when considered in relation to the original resolution or plan for the River East Development Area and the purposes of state law I.C. 36-7-14; and
- 5. The resolution or plan, with the proposed amendment, conforms to the comprehensive plan for the City.

<u>Acquisition of Real Property in the River East Development Area</u>

In connection with the accomplishment of this River East Development Plan, the South Bend Redevelopment Commission shall include all parcels with the boundaries set forth above on the acquisition list attached as Appendix C and shall follow the procedures set forth in state law (I.C. 36-7-14-19 or I. C. 36-7-14-19.5).

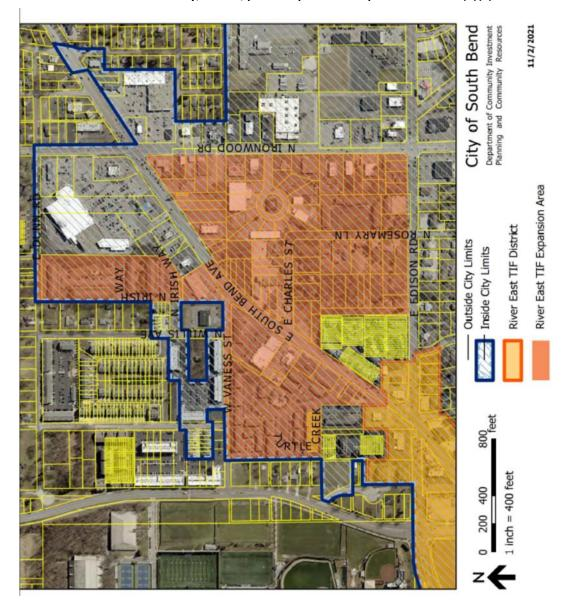
<u>Procedure for Amendment of the River East Development Area Plan</u>

The River East Development Area Plan may be amended by resolution of the South Bend Redevelopment Commission in accordance with state law (I.C. 36-7-14-17.5), which currently has requirements for Council and public input and comment. Any change affecting any property or contractual right may be made only in accordance with applicable state and local laws.

APPENDIX

Appendix A – MAP OF DEVELOPMENT AREA BOUNDARY

Provides boundary, streets, public improvements per IC 36-7-14-15(b)(1)



Appendix B – LEGAL DESCRIPTION

BEGINNING AT THE INTERSECTION OF THE CENTERLINE OF THE ST. JOSEPH RIVER WITH THE CENTERLINE OF CORBY BOULEVARD EXTENDED WEST; THENCE MEANDERING IN A SOUTHERLY AND SOUTHEASTERLY DIRECTION ALONG THE CENTERLINE OF SAID ST. JOSEPH RIVER TO A POINT WHICH IS PERPENDICULAR TO AND 100 FEET MORE OR LESS. WEST OF THE NORTH-SOUTH QUARTER LINE OF SECTION 18, TOWNSHIP 37 NORTH, RANGE 3 EAST, PORTAGE TOWNSHIP, CITY OF SOUTH BEND, ST. JOSEPH COUNTY, INDIANA, THENCE SOUTH TO THE NORTHEAST CORNER OF A PARCEL OF GROUND HAVING A TAX KEY NUMBER OF 18-7073-2693 IN RECORDS OF THE ST. JOSEPH COUNTY, INDIANA, AUDITOR'S OFFICE; THENCE SOUTH ALONG THE EAST LINE OF SAID PARCEL AND ITS' SOUTHERLY EXTENSION TO A POINT OF INTERSECTION WITH THE SOUTHERLY RIGHT-OF-WAY LINE OF LINCOLNWAY EAST; THENCE EAST ALONG SAID SOUTHERLY RIGHT-OF-WAY LINE TO A POINT WHICH IS PERPENDICULAR TO AND 66 FEET MORE OR LESS SOUTH OF THE SOUTHEAST CORNER OF A PARCEL OF GROUND HAVING A TAX KEY NUMBER OF 18-7079-288409 IN RECORDS OF SAID AUDITOR'S OFFICE; THENCE NORTHERLY, 66 FEET MORE OR LESS TO THE SOUTHEAST CORNER OF SAID PARCEL; THENCE ALONG THE EASTERLY AND NORTHERLY LINE OF SAID PARCEL AND THE NORTHERLY LINE OF A PARCEL OF GROUND HAVING A TAX KEY NUMBER OF 18-7079-2884 IN RECORDS OF SAID AUDITOR'S OFFICE TO THE NORTHEAST CORNER OF SAID PARCEL; THENCE NORTHERLY TO THE CENTERLINE OF THE ST. JOSEPH RIVER; THENCE IN A WESTERLY DIRECTION ALONG SAID CENTERLINE TO A POINT WHICH IS PERPENDICULAR TO AND 40 FEET MORE OR LESS EAST OF THE NORTH-SOUTH QUARTER LINE OF SAID SECTION 18; THENCE NORTH TO A POINT OF INTERSECTION WITH THE NORTH RIGHT-OF-WAY LINE OF NORTH SIDE BOULEVARD; THENCE WEST ALONG SAID NORTH RIGHT-OF-WAY LINE TO A POINT OF INTERSECTION WITH THE EAST LINE OF LOT # 39 OF THE PLAT OF "EUCLID PARK" AS RECORDED IN THE RECORDS OF SAID COUNTY EXTENDED SOUTH; THENCE NORTH ALONG SAID EXTENDED LINE, THE EAST LINE OF SAID LOT AND SAID LINE EXTENDED NORTH TO A POINT OF INTERSECTION WITH THE CENTERLINE OF FIRST VACATED EAST-WEST 14 FOOT WIDE PUBLIC ALLEY NORTH OF NORTHSIDE BOULEVARD; THENCE WEST ALONG SAID CENTERLINE TO THE EAST LINE OF A NORTH-SOUTH 14 FOOT WIDE PUBLIC ALLEY; THENCE NORTH ALONG SAID EAST LINE TO A POINT OF INTERSECTION WITH THE NORTH LINE OF LOT #40 IN SAID PLAT EXTENDED EAST; THENCE WEST ALONG SAID EXTENDED LINE AND NORTH LOT LINE TO THE NORTHWEST CORNER OF SAID LOT; THENCE NORTH 14 FOOT TO THE SOUTH LINE OF LOT # 42 IN SAID PLAT; THENCE WEST ALONG SAID SOUTH LINE TO THE EAST RIGHT-OF-WAY LINE OF CLOVER STREET; THENCE NORTH ALONG SAID EAST LINE TO THE CENTERLINE OF A VACATED 14 FOOT WIDE EAST-WEST PUBLIC ALLEY LOCATED NORTH OF AND ADJACENT TO LOT # 46 IN SAID PLAT; THENCE WEST ON THE EXTENDED CENTERLINE OF SAID VACATED ALLEY TO A POINT ON THE EAST LINE OF A NORTH-SOUTH 14 FOOT WIDE PUBLIC ALLEY, SAID POINT BEING 7 FEET NORTH OF THE NORTHWEST CORNER OF LOT # 109 IN SAID PLAT; THENCE NORTH ALONG SAID EAST LINE TO A POINT OF INTERSECTION WITH THE SOUTH LINE OF LOT # 36 IN THE PLAT OF "HIBBERD PLACE" AS RECORDED IN THE RECORDS OF SAID COUNTY, EXTENDED EAST; THENCE WEST ALONG SAID EXTENDED LINE AND THE SOUTH LINE OF SAID LOT TO THE EAST RIGHT-OF-WAY LINE OAKLAND STREET; THENCE NORTH ALONG SAID EAST LINE TO A POINT OF INTERSECTION WITH THE NORTH LINE OF A PARCEL WITH ST. JOSEPH COUNTY INDIANA AUDITOR'S TAX KEY NUMBER 18-6020-0510, EXTENDED EAST; THENCE WEST ALONG SAID EXTENDED LINE AND NORTH PARCEL LINE TO THE EAST LINE OF A 14 FOOT WIDE NORTH-SOUTH PUBLIC ALLEY; THENCE NORTH ALONG SAID EAST LINE TO A POINT OF INTERSECTION WITH THE SOUTH LINE OF LOT # 43 IN THE PLAT OF "OAKLAND PARK REVISED PLAT" AS RECORDED IN THE RECORDS OF SAID COUNTY, EXTENDED EAST; THENCE WEST ALONG SAID EXTENDED LINE AND SOUTH LOT LINE TO THE EAST RIGHT-OF-WAY LINE OF EMERSON AVENUE; THENCE NORTH ALONG SAID EAST LINE TO A POINT OF INTERSECTION WITH THE CENTERLINE OF HILDRETH STREET; THENCE WEST ALONG SAID CENTERLINE TO A POINT OF INTERSECTION WITH THE EAST RIGHT-OF-WAY LINE OF ROBERTS STREET; THENCE NORTH ALONG SAID .EAST LINE TO A POINT OF INTERSECTION WITH THE NORTH RIGHT-OF-WAY LINE OF RUSKIN STREET; THENCE WEST ALONG SAID NORTH LINE TO A POINT OF INTERSECTION WITH THE EAST RIGHT-OF-WAY LINE OF LOUISE STREET; THENCE NORTH ALONG SAID EAST LINE TO A POINT OF INTERSECTION WITH THE SOUTH LINE OF THE FIRST 14 FOOT WIDE EAST-WEST PUBLIC ALLEY SOUTH OF MISHAWAKA AVENUE; THENCE EAST ALONG THE SOUTH LINE OF SAID ALLEY TO A POINT OF INTERSECTION WITH THE EAST RIGHT-OF-WAY LINE OF ESTHER STREET; THENCE NORTH ALONG SAID EAST LINE TO A POINT OF INTERSECTION WITH THE SOUTH RIGHT-OF-WAY LINE OF MISHAWAKA AVENUE; THENCE EAST ALONG SAID SOUTH RIGHT-OF-WAY LINE TO A POINT OF INTERSECTION WITH THE NORTHWEST CORNER OF A PARCEL OF GROUND HAVING A TAX KEY NUMBER OF 18-6027-073301 IN RECORDS OF THE ST. JOSEPH COUNTY, INDIANA, AUDITOR'S OFFICE; THENCE SOUTH ALONG THE WESTERLY LINE OF SAID PARCEL TO THE SOUTHWEST CORNER OF SAID PARCEL; THENCE EAST ALONG THE SOUTH LINE OF SAID PARCEL AND ITS' EASTERLY EXTENSION TO ON THE EAST RIGHT-OF-WAY LINE OF 21ST STREET; THENCE SOUTH ALONG SAID EAST RIGHT-OF-WAY LINE TO THE SOUTHWEST CORNER OF LOT # 5 IN THE PLAT OF "DUNN'S 1ST ADDITION" AS RECORDED IN THE RECORDS OF SAID COUNTY; THENCE EAST ALONG THE SOUTH LINE OF SAID LOT # 5 AND ITS' EASTERLY EXTENSION TO A POINT ON THE EAST RIGHT-OF-WAY LINE OF A 14 FOOT WIDE NORTH-SOUTH PUBLIC ALLEY; THENCE NORTH ALONG SAID EAST RIGHT-OF-WAY LINE TO THE SOUTHWEST CORNER OF A PARCEL OF GROUND HAVING A TAX KEY NUMBER OF 18-6032-0936 IN RECORDS OF THE ST. JOSEPH COUNTY, INDIANA, AUDITOR'S OFFICE; THENCE EAST ALONG THE SOUTH LINE OF SAID PARCEL AND ITS' EASTERLY EXTENSION TO A POINT OF INTERSECTION WITH THE EAST RIGHT-OF-WAY LINE OF IRONWOOD DRIVE; THENCE NORTH ALONG SAID EAST RIGHT-OF-WAY LINE TO THE SOUTHWEST CORNER OF LOT # 31 IN THE PLAT OF "RIVER PARK ADDITION" AS RECORDED IN THE RECORDS OF SAID COUNTY; THENCE EAST ALONG THE SOUTH LINE OF SAID LOT AND LOT # 34 IN SAID PLAT AND ITS' EASTERLY EXTENSION TO A POINT OF INTERSECTION WITH THE EAST RIGHT-OF-WAY LINE OF 23RD STREET, SAID POINT ALSO BEING THE SOUTHWEST CORNER OF LOT # 60 IN SAID PLAT; THENCE ALONG SAID SOUTH LINE TO THE SOUTHEAST CORNER OF SAID LOT # 60; THENCE EAST 14 FEET MORE OR LESS TO THE NORTHWEST CORNER OF LOT # 96 IN SAID PLAT, SAID LOT CORNER ALSO BEING ON THE SOUTH RIGHT-OF-WAY LINE OF A 12 FOOT WIDE EAST-WEST PUBLIC ALLEY; THENCE EAST ALONG SAID SOUTH RIGHT-OF-WAY LINE AND ITS' EASTERLY EXTENSION TO A POINT OF INTERSECTION WITH THE EAST RIGHT-OF-WAY LINE OF 25TH STREET, SAID POINT ALSO BEING THE SOUTHWEST CORNER OF LOT # 100 IN SAID PLAT; THENCE EAST ALONG THE SOUTH LINE OF SAID LOT # 110 AND ITS' EASTERLY EXTENSION TO A POINT OF INTERSECTION WITH THE EAST RIGHT-OF-WAY LINE OF A 14 FOOT WIDE NORTH-SOUTH PUBLIC ALLEY; THENCE NORTH ALONG SAID EAST RIGHT-OF-WAY LINE TO THE SOUTHWEST CORNER OF A PARCEL OF GROUND HAVING A TAX KEY NUMBER OF 18-6034-1071 IN RECORDS OF THE ST. JOSEPH COUNTY, INDIANA, AUDITOR'S OFFICE; THENCE EAST ALONG THE SOUTH LINE OF SAID PARCEL TO A POINT OF INTERSECTION WITH THE WEST LINE OF A PARCEL OF GROUND HAVING A TAX KEY NUMBER OF 18-6034-1072 IN RECORDS OF THE ST. JOSEPH COUNTY, INDIANA, AUDITOR'S OFFICE; THENCE SOUTH ALONG SAID WEST LINE TO THE SOUTHWEST CORNER OF SAID PARCEL; THENCE EAST ALONG THE SOUTH LINE OF SAID PARCEL AND ITS' EASTERLY EXTENSION TO A POINT OF INTERSECTION WITH THE EAST RIGHT-OF-WAY LINE OF 26TH STREET; THENCE NORTH ALONG EAST RIGHT-OF-WAY LINE TO THE SOUTHWEST CORNER OF A PARCEL OF GROUND HAVING A TAX KEY NUMBER OF 18-6038-1181 IN RECORDS OF THE ST. JOSEPH COUNTY, INDIANA, AUDITOR'S OFFICE; THENCE EAST ALONG THE SOUTH LINE OF SAID PARCEL TO A POINT OF INTERSECTION WITH THE WEST LINE OF A PARCEL OF A PARCEL OF GROUND HAVING A TAX KEY NUMBER OF 18-6038-1183 IN RECORDS OF THE ST. JOSEPH COUNTY, INDIANA, AUDITOR'S OFFICE; THENCE SOUTH ALONG SAID WEST LINE TO THE SOUTHWEST CORNER OF SAID PARCEL; THENCE EAST ALONG THE SOUTH LINE OF SAID PARCEL TO THE SOUTHEAST CORNER OF SAID PARCEL, SAID PARCEL CORNER BEING ON THE WEST RIGHT-OF-WAY LINE OF A 14 FOOT WIDE NORTH-SOUTH PUBLIC ALLEY; THENCE SOUTH ALONG SAID WEST LINE TO A POINT WHICH IS PERPENDICLULAR TO AND 14 FEET MORE OR LESS WEST OF THE SOUTHWEST CORNER A PARCEL OF GROUND HAVING A TAX KEY NUMBER OF 18-6137-4710 IN RECORDS OF THE ST. JOSEPH COUNTY, INDIANA, AUDITOR'S OFFICE; THENCE EAST 14 FEET MORE OR LESS TO SAID SOUTHWEST PARCEL CORNER; THENCE EAST ALONG THE SOUTH LINE OF SAID PARCEL TO THE SOUTHEAST CORNER OF SAID PARCEL; THENCE NORTH ALONG THE EAST LINE OF SAID PARCEL TO THE SOUTHWEST CORNER OF A PARCEL OF GROUND HAVING A TAX KEY NUMBER OF 18-6137-471001 IN RECORDS OF THE ST. JOSEPH COUNTY, INDIANA, AUDITOR'S OFFICE; THENCE EAST ALONG THE SOUTH LINE OF SAID PARCEL AND ITS' EASTERLY EXTENTION TO A POINT OF INTERSECTION WITH THE EAST RIGHT-OF-WAY LINE OF 27TH STREET; THENCE SOUTH ALONG SAID EAST RIGHT-OF-WAY LINE TO THE SOUTHWEST CORNER OF A PARCEL OF GROUND HAVING A TAX KEY NUMBER OF 18-6038-1210 IN RECORDS OF THE ST. JOSEPH COUNTY, INDIANA, AUDITOR'S OFFICE; THENCE EAST ALONG THE SOUTH LINE OF SAID PARCEL AND ITS EASTERLY EXTENSION TO A POINT OF INTERSECTION WITH THE EAST RIGHT-OF-WAY LINE OF A 14 FOOT WIDE NORTH-SOUTH PUBLIC ALLEY; THENCE NORTH ALONG SAID EAST RIGHT-OF-WAY LINE TO THE SOUTHWEST CORNER OF A PARCEL OF GROUND HAVING A TAX KEY NUMBER OF 18-6038-1217 IN RECORDS OF THE ST. JOSEPH COUNTY, INDIANA, AUDITOR'S OFFICE; THENCE EAST ALONG THE SOUTH LINE OF SAID PARCEL TO THE SOUTHEAST CORNER OF SAID PARCEL; THENCE NORTH ALONG THE EAST LINE OF SAID PARCEL TO THE SOUTHWEST CORNER OF A PARCEL OF GROUND HAVING A TAX KEY NUMBER OF 18-6038-1218 IN RECORDS OF THE ST. JOSEPH COUNTY, INDIANA, AUDITOR'S OFFICE; THENCE EAST ALONG THE SOUTH LINE OF SAID PARCEL AND ITS' EASTERLY EXTENSION TO A POINT OF INTERSECTION WITH THE EAST RIGHT-OF-WAY LINE OF 28TH STREET: THENCE SOUTH ALONG SAID EAST RIGHT-OF-WAY LINE TO THE SOUTHWEST CORNER OF A PARCEL OF GROUND HAVING A TAX KEY NUMBER OF 18-6043-1405 IN RECORDS OF THE ST. JOSEPH COUNTY, INDIANA, AUDITOR'S OFFICE; THENCE EAST ALONG THE SOUTH LINE OF SAID PARCEL TO THE SOUTHEAST CORNER OF SAID PARCEL, SAID POINT BEING ON THE WEST RIGHT-OF-WAY LINE OF A 14 FOOT WIDE NORTH-SOUTH PUBLIC ALLEY; THENCE SOUTHEASTERLY 14 FEET MORE OR LESS, CROSSING SAID ALLEY TO A POINT OF INTERSECTION WITH THE NORTHWEST CORNER OF LOT # 15 IN THE PLAT OF "NURSERY PLACE" AS RECORDED IN THE RECORDS OF SAID COUNTY, SAID NORTHWEST LOT CORNER ALSO BEING ON THE EAST RIGHT-OF-WAY LINE OF SAID PUBLIC ALLEY; THENCE NORTHEASTERLY AND EASTERLY ALONG THE SOUTHERLY LINE OF A 12 FOOT WIDE MORE OR LESS EAST-WEST PUBLIC ALLEY AND ITS' EASTERLY EXTENSION TO A POINT OF INTERSECTION WITH THE EAST RIGHT-OF-WAY LINE OF A 16 FOOT WIDE NORTH-SOUTH PUBLIC ALLEY; THENCE NORTH ALONG SAID EAST RIGHT-OF-WAY LINE TO THE NORTHWEST CORNER OF LOT # 3 IN THE PLAT OF "EGGLESTON'S 1ST ADDITION" AS RECORDED IN THE RECORDS OF SAID COUNTY; THENCE EAST ALONG THE NORTH LINE OF SAID LOT AND ITS' EASTERLY EXTENSION TO A POINT OF INTERSECTION WITH THE EAST RIGHT-OF-WAY LINE OF 30TH STREET, SAID POINT ALSO BEING THE NORTHWEST CORNER OF PARCEL OF GROUND HAVING A TAX KEY NUMBER OF 18-6045-1479 IN RECORDS OF THE ST. JOSEPH COUNTY, INDIANA, AUDITOR'S OFFICE; THENCE EAST ALONG THE NORTH LINE OF SAID PARCEL TO A POINT OF INTERSECTION WITH THE WEST LINE OF A PARCEL OF GROUND HAVING A TAX KEY NUMBER OF 18-6045-148401 IN RECORDS OF THE ST. JOSEPH COUNTY, INDIANA, AUDITOR'S OFFICE; THENCE SOUTH ALONG THE WEST LINE OF SAID PARCEL TO THE SOUTHWEST CORNER OF SAID PARCEL; THENCE EAST ALONG THE SOUTH LINE OF SAID PARCEL AND ITS' EASTERLY EXTENSION TO A POINT OF INTERSECTION WITH THE EAST RIGHT-OF-WAY LINE OF 31ST STREET; THENCE NORTH ALONG SAID EAST RIGHT-OF-WAY LINE TO THE NORTHWEST CORNER OF LOT # 4 IN THE PLAT OF "FORDHAM SUBDIVISION" AS RECORDED IN THE RECORDS OF SAID COUNTY. SAID LOT CORNER ALSO BEING ON THE SOUTH RIGHT-OF-WAY LINE OF A 14 FOOT WIDE EAST-WEST PUBLIC ALLEY; THENCE EAST ALONG SAID SOUTH RIGHT-OF-WAY LINE AND ITS EASTERLY EXTENSION TO A POINT OF INTERSECTION WITH THE EAST RIGHT-OF-WAY LINE OF 34TH STREET; THENCE SOUTH ALONG SAID EAST RIGHT-OF-WAY LINE TO THE SOUTHWEST CORNER OF A PARCEL OF GROUND HAVING A TAX KEY NUMBER OF 18-6054-1807 IN RECORDS OF THE ST. JOSEPH COUNTY, INDIANA, AUDITOR'S OFFICE; THENCE EAST ALONG THE SOUTH LIINE OF SAID PARCEL AND ITS' EASTERLY EXTENSION TO A POINT OF INTERSECTION WITH THE EAST RIGHT-OF-WAY LINE OF A 14 FOOT WIDE NORTH-SOUTH PUBLIC ALLEY; THENCE NORTH ALONG SAID EAST RIGHT-OF-WAY LINE TO THE NORTHWEST CORNER OF LOT # 189 IN SAID PLAT, SAID NORTHWEST LOT CORNER ALSO BEING ON THE SOUTH RIGHT-OF-WAY LINE OF 14 FOOT WIDE EAST-WEST PUBLIC ALLEY; THENCE EAST ALONG SAID SOUTH RIGHT-OF-WAY LINE AND ITS' EASTERLY EXTENSION TO A POINT OF INTERSECTION WITH THE CENTERLINE OF LOGAN STREET; THENCE NORTH ALONG SAID CENTERLINE TO A POINT WHICH IS PERPENDICULAR TO AND 35 FEET MORE OR LESS EAST OF THE SOUTHEAST CORNER OF LOT # 4 IN THE PLAT OF "RIVERDALE 1ST ADDITION" AS RECORDED IN THE RECORDS OF SAID COUNTY; THENCE WEST 35 FEET MORE OR LESS TO SAID SOUTHEAST LOT CORNER, SAID LOT CORNER ALSO BEING ON THE NORTH RIGHT-OF-WAY LINE OF A 14 FOOT WIDE EAST-WEST PUBLIC ALLEY; THENCE WEST ALONG SAID NORTH RIGHT-OF-WAY LINE TO THE SOUTHWEST CORNER OF LOT # 5 IN THE PLAT OF COLONIAL GARDEN'S" AS RECORDED IN THE RECORDS OF SAID COUNTY; THENCE SOUTHWESTERLY 14 FEET MORE OR LESS TO THE SOUTHEAST CORNER OF LOT # 218 IN THE PLAT OF "BERNER GROVE 1ST ADDITION" AS RECORDED IN THE RECORDS OF SAID COUNTY, SAID SOUTHEAST LOT CORNER ALSO BEING ON THE NORTH RIGHT-OF-WAY LINE OF A 12 FOOT WIDE EAST-WEST PUBLIC ALLEY; THENCE WEST ALONG SAID NORTH RIGHT-OF-WAY LINE AND ITS' WESTERLY EXTENTION TO A POINT OF INTERSECTION WITH THE WEST RIGHT-OF-WAY LINE OF 25TH STREET; THENCE NORTH ALONG SAID WEST RIGHT-OF-WAY LINE TO THE NORTHEAST CORNER OF A PARCEL OF GROUND HAVING A TAX KEY NUMBER OF 18-6063-2174 IN RECORDS OF THE ST. JOSEPH COUNTY, INDIANA, AUDITOR'S OFFICE; THENCE WEST ALONG THE NORTH LINE OF SAID PARCEL AND ITS' WESTERLY EXTENSION TO A POINT OF INTERSECTION WITH THE WEST RIGHT-OF-WAY LINE OF A 14 FOOT WIDE NORTH-SOUTH PUBLIC ALLEY; THENCE SOUTH ALONG SAID WEST LINE TO THE SOUTHEAST CORNER OF LOT # 78 IN SAID PLAT OF "BERNER GROVE 1ST ADDITION", SAID SOUTHEAST LOT CORNER ALSO BEING ON THE NORTH RIGHT-OF-WAY LINE OF A 12 FOOT WIDE EAST-WEST PUBLIC ALLEY; THENCE WEST ALONG SAID NORTH RIGHT-OF-WAY LINE AND ITS' WESTERLY EXTENSION TO A POINT OF INTERSECTION WITH THE WEST RIGHT-OF-WAY LINE OF 24TH STREET; THENCE NORTH ALONG SAID WEST RIGHT-OF-WAY LINE TO THE NORTHEAST CORNER OF # 57 IN SAID PLAT; THENCE WEST ALONG THE NORTH LINE OF SAID LOT AND ITS' WESTERLY EXTENSON TO THE WEST RIGHT-OF-WAY LINE OF A 14 FOOT WIDE NORTH-SOUTH PUBLIC ALLEY; THENCE SOUTH ALONG SAID WEST RIGHT-OF-WAY LINE TO THE SOUTHEAST CORNER OF LOT # 50 IN SAID PLAT, SAID SOUTHEAST LOT CORNER ALSO BEING ON THE NORTH RIGHT-OF-WAY LINE OF A 12 FOOT WIDE EAST-WEST PUBLIC ALLEY; THENCE WEST ALONG SAID NORTH RIGHT-OF-WAY LINE AND ITS' WESTERLY EXTENSION TO A POINT OF INTERSECTION WITH THE WEST RIGHT-OF-WAY LINE OR IRONWOOD DRIVE; THENCE NORTH ALONG SAID WEST RIGHT-OF-WAY LINE TO SOUTHEAST CORNER OF LOT # 3 IN SAID PLAT; THENCE WEST ALONG THE SOUTH LINE OF SAID LOT TO THE SOUTHWEST CORNER OF SAID LOT, SAID SOUTHWEST CORNER ALSO BEING ON THE EAST RIGHT-OF-WAY LINE OF 14 FOOT WIDE NORTH-SOUTH PUBLIC ALLEY; THENCE NORTH ALONG SAID EAST RIGHT-OF-WAY LINE TO THE SOUTHWEST CORNER OF LOT # 134 IN THE PLAT OF "HASTINGS, WOODWARD & GRAY'S ADDITION" AS RECORDED IN THE RECORDS OF SAID COUNTY, SAID LOT CORNER ALSO BEING ON THE SOUTH LINE OF A PARCEL OF GROUND HAVING A TAX KEY NUMBER OF 18-6077-2673 IN RECORDS OF THE ST. JOSEPH COUNTY, INDIANA, AUDITOR'S OFFICE; THENCE WEST ALONG THE SOUTH LINE OF SAID PARCEL TO THE SOUTHWEST CORNER OF SAID PARCEL; THENCE NORTH ALONG THE WEST LINE OF SAID PARCEL TO THE SOUTHEAST CORNER OF A PARCEL OF GROUND HAVING A TAX KEY NUMBER OF 18-6126-451402 IN RECORDS OF THE ST. JOSEPH COUNTY, INDIANA, AUDITOR'S OFFICE; THENCE WEST ALONG THE SOUTH LINE OF SAID PARCEL TO THE SOUTHWEST CORNER OF SAID PARCEL; THENCE NORTH ALONG THE WEST LINE OF SAID PARCEL TO THE NORTHWEST CORNER OF SAID PARCEL, SAID NORTHWEST PARCEL CORNER ALSO BEING ON THE SOUTHERLY RIGHT-OF-WAY LINE OF THE GRAND TRUNK WESTERN RAILROAD; THENCE SOUTHWESTERLY ALONG SAID SOUTHERLY LINE AND ITS' WESTERLY EXTENSION TO A POINT OF INTERSECTION WITH THE WEST RIGHT-OF-WAY LINE OF GREENLAWN AVENUE; THENCE SOUTH ALONG SAID WEST RIGHT-OF-WAY LINE AND ITS' SOUTHERLY EXTENSION TO A POINT OF INTERSECTION WITH THE SOUTH RIGHT-OF-WAY LINE OF WALL STREET; THENCE EAST ALONG SAID SOUTH RIGHT-OF-WAY LINE TO THE WEST LINE OF A PARCEL OF GROUND HAVING A TAX KEY NUMBER OF 18-6126-451401 IN RECORDS OF THE ST. JOSEPH COUNTY, INDIANA, AUDITOR'S OFFICE; THENCE SOUTH ALONG SAID WEST LINE TO A POINT OF INTERSECTION WITH THE NORTH RIGHT-OF-WAY LINE OF MISHAWAKA AVENUE; THENCE WEST ALONG SAID NORTH RIGHT-OF-WAY LINE TO A POINT OF INTERSECTION WITH THE EAST RIGHT-OF-WAY LINE OF TWYCKENHAM DRIVE: THENCE NORTH ALONG SAID EAST RIGHT-OF-WAY LINE TO A POINT OF INTERSECTION WITH THE NORTH LINE OF THE FIRST 14 FOOT WIDE EAST-WEST PUBLIC ALLEY NORTH OF MISHAWAKA AVENUE, EXTENDED EAST; THENCE WEST ALONG SAID EXTENDED LINE AND THE NORTH LINE OF SAID PUBLIC ALLEY TO A POINT OF INTERSECTION WITH THE EAST LINE OF EMERSON AVENUE; THENCE CONTINUING WEST TO THE SOUTHEAST CORNER OF LOT # 711 IN THE PLAT OF "WHITCOMB & KELLER'S 3RD SUNNYMEADE" AS RECORDED IN THE RECORDS OF SAID COUNTY; THENCE CONTINUING ALONG THE SOUTH AND WEST LINE OF SAID LOT AND THE WEST LINES OF LOTS # 711, # 710, # 709 AND # 708 IN SAID PLAT AND THE NORTHERLY EXTENTION OF THE WEST LINE OF SAID LOT # 708 TO A POINT OF INTERSECTION WITH THE SOUTHERLY RIGHT-OF-WAY LINE OF THE GRAND TRUNK WESTERN RAILROAD RIGHT-OF-WAY; THENCE NORTHWESTERLY A DISTANCE OF 100 FEET MORE OR LESS TO THE NORTHERLY RIGHT-OF-WAY LINE OF SAID RAILROAD; THENCE SOUTHWESTERLY ALONG SAID NORTHERLY LINE TO THE SOUTHEASTERLY CORNER OF LOT # 508 IN SAID PLAT; THENCE NORTHWESTERLY ALONG THE SOUTHERLY LINE OF SAID LOT A DISTANCE OF 41.4 FEET MORE OR LESS; THENCE SOUTHWESTERLY A DISTANCE OF 30 FEET MORE OR LESS TO THE SOUTHERLY LINE OF LOT # 507 IN SAID PLAT; THENCE NORTHWESTERLY ALONG SAID SOUTHELY LINE AND CROSSING LONGFELLOW AVENUE (70 FT. WIDE) TO A POINT OF INTERSECTION WITH THE NORTHERLY RIGHT-OF-WAY LINE OF SAID LONGFELLOW AVENUE; THENCE SOUTHWESTERLY ALONG SAID NORTHERLY LINE TO THE SOUTHWESTERLY CORNER OF LOT # 485 IN SAID PLAT; THENCE NORTHWESTERLY ALONG THE WEST LINE OF SAID LOT TO THE NORTHWEST CORNER OF SAID LOT, SAID CORNER BEING ON THE EASTERLY LINE OF A 14 FOOT WIDE PUBLIC ALLEY; THENCE ALONG THE EASTERLY AND NORTHERLY LINE OF SAID ALLEY AND ITS WESTERLY EXTENTION TO A POINT ON THE SOUTH LINE OF LOT # 434 IN SAID PLAT OF "WHITCOMB & KELLER'S 3RD SUNNYMEADE" AS RECORDED IN THE RECORDS OF SAID COUNTY; THENCE WESTERLY ALONG THE SOUTH LINE OF SAID LOT # 434 AND LOTS 433, 432, 431, AND 430 TO THE SOUTHWEST CORNER OF SAID LOT 430; THENCE NORTHWESTERLY ALONG THE WEST LINE OF SAID LOT TO THE NORTHWEST CORNER OF SAID LOT; THENCE IN A NORTHWESTERLY DIRECTION CROSSING BELMONT AVE. (60 FT. R/W) TO THE SOUTHWEST CORNER OF LOT #425 IN SAID PLAT, SAID CORNER ALSO BEING THE EAST LINE OF A 14 FOOT WIDE NORTH-SOUTH PUBLIC ALLEY; THENCE NORTH ALONG SAID EAST LINE TO A POINT OF INTERSECTION WITH THE NORTH RIGHT-OF-WAY LINE OF SOUTH STREET; THENCE WEST ALONG SAID NORTH LINE TO A POINT OF INTERSECTION WITH THE EAST RIGHT-OF-WAY LINE OF EDDY STREET; THENCE NORTH ALONG THE EAST RIGHT-OF-WAY LINE OF EDDY STREET AND CROSSING SUNNYMEADE AVENUE (60 FT. WIDE), WAYNE STREET (80 FT. WIDE), JEFFERSON BOULEVARD (82.5 FT. WIDE), COLFAX AVENUE (82.5 FT. WIDE) AND CONTINIUING ALONG SAID EAST RIGHT-OF-WAY TO A POINT OF INTERSECTION WITH THE CENTERLINE OF LA SALLE AVENUE; THENCE EAST ALONG SAID CENTERLINE TO THE CENTERLINE OF SUNNYSIDE AVENUE; THENCE NORTH ALONG SAID CENTERLINE TO THE CENTERLINE OF ROCKNE DRIVE; THENCE NORTHEASTERLY ALONG SAID CENTERLINE TO THE EAST RIGHT-OF-WAY LINE OF TWYCKENHAM DRIVE; THENCE NORTH ALONG SAID EAST RIGHT-OF-WAY LINE TO THE SOUTHWEST CORNER OF LOT 38 IN WOODED ESTATES AS SHOWN IN THE OFFICE OF THE RECORDER OF ST. JOSEPH COUNTY, INDIANA; THENCE NORTHEASTERLY ALONG THE SOUTHEAST LINES OF LOTS 38, 37 AND 36 TO THE SOUTHWESTERLY RIGHT-OF-WAY LINE OF WHITE OAK DRIVE; THENCE NORTHEASTERLY TO THE SOUTHWESTERLY CORNER OF LOT 35 IN SAID WOODED ESTATES; THENCE NORTHEASTERLY ALONG THE SOUTHEASTERLY LINES OF LOTS 35, 34, 33, 32, 31 AND 30 IN SAID WOODED ESTATES TO THE WESTERLY RIGHT-OF-WAY LINE OF BLACK OAK DRIVE; THENCE NORTHEASTERLY TO THE NORTHWEST CORNER OF LOT 48 IN SAID WOODED ESTATES; THENCE EAST ALONG THE NORTH LINE OF LOTS 48, 51, 52, 53 AND 54 TO THE CENTERLINE OF OAK RIDGE DRIVE; THENCE NORTHERLY ALONG SAID CENTERLINE TO THE CENTERLINE OF EDISON ROAD; THENCE WEST TO THE EAST LINE OF LOT 5 VACVAL AND DAVIDSON SUBDIVISION PROJECTED SOUTH; THENCE NORTH ALONG SAID EAST LINE AND ITS PROJECTION TO THE NORTHEAST CORNER OF SAID LOT 5; THENCE WEST TO THE SOUTHEASTERLY RIGHT-OF-WAY LINE OF SOUTH BEND AVENUE (A.K.A. S.R. 23); THENCE NORTHEASTERLY ALONG SAID SOUTHEASTERLY LINE TO A POINT OF INTERSECTION WITH THE NORTH LINE OF THE OAK HILL CONDOMINIUM; THENCE EAST ALONG SAID NORTH LINE TO A POINT OF INTERSECTION WITH THE WEST RIGHT-OF-WAY LINE OF HARRINGTON DRIVE; THENCE SOUTH ALONG SAID WEST LINE TO A POINT OF INTERSECTION WITH THE NORTH RIGHT-OF-WAY LINE OF EDISON ROAD; THENCE EAST ALONG SAID NORTH RIGHT-OF-WAY LINE TO A POINT OF INTERSECTION WITH THE WEST RIGHT-OF-WAY LINE OF IRONWOOD DRIVE; THENCE NORTH ALONG SAID WEST LINE TO A POINT OF INTERSECTION WITH THE SOUTH LINE OF A PARCEL OF GROUND HAVING A TAX KEY NUMBER OF 24-1001-0432 AS SHOWN IN THE RECORDS OF THE ST. JOSEPH COUNTY AUDITOR'S OFFICE; THENCE WEST ALONG SAID SOUTH LINE TO THE SOUTHWEST CORNER OF SAID PARCEL; THENCE NORTH ALONG THE WEST LINE OF SAID PARCEL TO THE SOUTHEASTERLY RIGHT-OF-WAY LINE OF SAID SOUTH BEND AVENUE (A.K.A. S.R. 23); THENCE SOUTHWESTERLY ALONG SAID LINE TO A POINT WHICH IS SOUTHEASTERLY OF THE SOUTHEAST CORNER OF A PARCEL OF GROUND HAVING A TAX KEY NUMBER OF 24-1106-5397.10 AS SHOWN IN THE RECORDS OF SAID AUDITOR'S OFFICE; THENCE NORTHWESTERLY CROSSING SAID SOUTH BEND AVENUE (A.K.A. S.R. 23) RIGHT-OF-WAY TO THE SOUTHEAST CORNER OF SAID PARCEL; THENCE CONTINUING NORTHWESTERLY ALONG THE EASTERLY LINE OF SAID PARCEL AND A PARCEL OF GROUND HAVING A TAX KEY NUMBER OF 24-1106-5397.14 TO THE NORTHEAST CORNER OF SAID LAST PARCEL; THENCE ALONG THE SOUTHERLY LINE OF A PARCEL OF GROUND HAVING A TAX KEY NUMBER OF 24-1106-5397.12 AS SHOWN IN THE RECORDS OF SAID AUDITOR'S OFFICE IN A EASTERLY AND NORTHEASTERLY DIRECTION TO THE SOUTHEAST CORNER OF SAID PARCEL; THENCE NORTH ALONG THE EAST LINE OF SAID PARCEL AND ITS NORTHERLY PROJECTION TO A POINT OF INTERSECTION WITH THE NORTH RIGHT-OF WAY LINE OF DUNN ROAD AND THE EXISTING CITY CORPORATE LIMIT LINE; THENCE WEST ALONG SAID NORTH LINE AND CORPORATION LINE TO A POINT WHICH IS DIRECTLY NORTH OF THE NORTHWEST CORNER OF SAID PARCEL WITH TAX KEY NUMBER 24-1106-5397.12; THENCE SOUTH TO SAID NORTHWEST PARCEL CORNER; THENCE CONTINUING ALONG THE WEST LINE OF SAID PARCEL AND ITS SOUTHERLY PROJECTION TO THE NORTHWEST CORNER OF THE PARCEL OF GROUND WITH SAID TAX KEY NUMBER OF 24-1106-5397.14; THENCE CONTINUING SOUTH ALONG THE WEST LINE OF SAID PARCEL AND A PARCEL WITH SAID TAX KEY NUMBER OF 24-1106-5397.10 TO A POINT OF INTERSECTION WITH THE NORTH RIGHT-OF-WAY LINE OF VANESS STREET; THENCE WEST ALONG SAID NORTH LINE TO A POINT WHICH IS DIRECTLY NORTH OF THE NORTHWEST CORNER OF A PARCEL OF GROUND HAVING A TAX KEY NUMBER OF 24-1003-0565 AS SHOWN IN THE RECORDS OF SAID AUDITOR'S OFFICE; THENCE SOUTH TO THE NORTHWEST CORNER OF SAID PARCEL; THENCE CONTINUING SOUTH ALONG THE WEST LINE OF SAID PARCEL TO THE SOUTHWEST CORNER OF SAID PARCEL; THENCE EAST ALONG THE SOUTH LINE OF SAID PARCEL TO THE NORTHEAST CORNER OF A PARCEL OF GROUND HAVING A TAX KEY NUMBER OF 24-1003-0568 AS SHOWN IN THE RECORDS OF SAID AUDITOR'S OFFICE; THENCE SOUTH ALONG THE EAST LINE OF SAID PARCEL TO THE NORTHEAST CORNER OF A PARCEL OF GROUND HAVING TAX KEY NUMBER 24-1008-0618 AS SHOWN IN THE RECORDS OF SAID AUDITOR'S OFFICE; THENCE WEST ALONG THE NORTH LINE OF SAID PARCEL TO THE NORTHWEST CORNER OF SAID PARCEL; THENCE SOUTH ALONG THE WEST LINE OF SAID PARCEL TO A POINT 208.71 NORTH OF THE SOUTH LINE OF THE SOUTHEAST QUARTER OF SECTION 31, TOWNSHIP 38 NORTH, RANGE 3 EAST, CLAY TOWNSHIP, ST. JOSEPH COUNTY, INDIANA; THENCE WEST PARALLEL WITH SAID SOUTH LINE, A DISTANCE OF 208.71 FEET; THENCE NORTH TO THE NORTHEAST CORNER OF THE JAMISON INN CONDOMINIUM; THENCE WEST ALONG THE NORTH LINE OF SAID JAMISON INN CONDOMINIUM TO THE CENTERLINE OF IVY ROAD; THENCE SOUTH ALONG SAID CENTERLINE OF IVY ROAD TO THE NORTH RIGHT-OF-WAY LINE OF EDISON ROAD; THENCE WESTERLY, SOUTHWESTERLY AND WESTERLY ALONG SAID NORTH RIGHT OF -WAY LINE OF EDISON ROAD AND CHANGING TO ANGELA BOULEVARD TO THE SOUTHWEST CORNER OF A PARCEL OF LAND HAVING TAX KEY NUMBER 18-5123-4392.03 IN RECORDS OF THE ST. JOSEPH COUNTY AUDITOR'S OFFICE; THENCE NORTH ALONG THE WEST PROPERTY LINE OF SAID TAX KEY NUMBER 18-5123-4392.03 TO THE CENTERLINE OF THE NOW VACATED ANGELA BOULEVARD; THENCE SOUTHWESTERLY ALONG SAID CENTERLINE OF THE NOW VACATED ANGELA BOULEVARD TO THE CENTERLINE OF NOTRE DAME AVENUE; THENCE WEST ALONG THE CENTERLINE OF ANGELA BOULEVARD TO THE WEST LINE OF LOT 95 UNIVERSITY HEIGHTS AS SHOWN IN THE OFFICE OF THE RECORDER OF ST. JOSEPH COUNTY, INDIANA PROJECTED NORTH; THENCE SOUTH ALONG THE WEST LINES OF LOTS 95, 94, 93, 92, 33 AND 32 TO THE SOUTHWEST CORNER OF SAID LOT 32; THENCE WEST ALONG THE NORTH LINES OF LOTS 29 THRU 6 IN UNIVERSITY HEIGHTS TO THE CENTERLINE OF LAWRENCE STREET; THENCE SOUTH ALONG SAID CENTERLINE TO THE CENTERLINE OF NAPOLEON STREET; THENCE WEST ALONG SAID CENTERLINE TO THE CENTERLINE OF NILES AVENUE; THENCE SOUTHEASTERLY ALONG SAID CENTERLINE TO THE CENTERLINE OF CORBY STREET; THENCE WEST ALONG SAID CENTERLINE AND ITS WESTERLY EXTENTION TO THE POINT OF BEGINNING.

CONTAINING 986.90 ACRES MORE OR LESS.

Appendix C - LIST OF PARCELS ADDED TO THE ACQUISITION LIST

Property Address	Parcel ID	Owner of Record
Unimproved Parcel	018-5001-000201	WHARF PARTNERS LLC
Unimproved Parcel	018-5001-000202	WHARF PARTNERS LLC
Unimproved Parcel	018-5001-000204	WHARF PARTNERS LLC
502 E COLFAX AVE	018-5004-0075	BUZALSKI RAYMOND E
510 E COLFAX AVE	018-5004-007501	SINGH BHOLA
512 E COLFAX AVE	018-5004-007502	SINGH BHOLA
122 S NILES AVE	018-5010-028510	RIVER RACE TOWNHOMES LLC
323 N EDDY ST	018-5017-0576	KRUSE ROBERT
Unimproved Parcel	018-5017-0586	
Unimproved Parcel	018-5017-0587	
Unimproved Parcel	018-5017-0588	
Unimproved Parcel	018-5018-0635	NGUYEN KEVIN
535 N EDDY ST	018-5027-0962	TIFFANY JOHN A
Unimproved Parcel	018-5027-0975	FERRUFINO MARTIN R & LUZ E
1046 E MINER ST	018-5027-0988	BUMBACA FILIPPO
513 N EDDY ST	018-5027-0999	NORTHEAST NEIGHBORHOOD
		REVITALIZATION ORGANIZATION INC
507 N EDDY ST	018-5027-1000	NORTHEAST NEIGHBORHOOD
		REVITALIZATION ORGANIZATION INC
501 N EDDY ST	018-5027-1001	MACSWAIN RYAN AND LORRAINE
741 N EDDY ST	018-5028-1010	FISCHER MICHAEL T & FISCHER MICHAEL J &
		FISCHER SEBASTIAN G
733 N EDDY ST	018-5028-1015	HOUSING AUTHORITY OF SOUTH BEND
729 N EDDY ST	018-5028-1016	HOUSING AUTHORITY OF THE CITY OF
		SOUTH BEND
727 N EDDY ST	018-5028-1017	NORTHEAST NEIGHBORHOOD
		REVITALIZATION ORGANIZATION INC
723 N EDDY ST	018-5028-1022	SMITH BRENDA & JONES MOSLEY DEBRA &
745 N 50 0 7	040 5000 4005	JONES CARLYN & ROMY & CLARENCE
715 N EDDY ST	018-5028-1025	BINGHAM MARVIN T
709 N EDDY ST	018-5028-1029	KING BROTHERS INVESTMENTS LLC
705 N EDDY ST	018-5028-1030	DORE PROPERTIES LLC
701 N EDDY ST	018-5028-1031	NORTHEAST NEIGHBORHOOD
COE NI EDDY CT	040 5000 4006	REVITALIZATION ORGANIZATION INC
625 N EDDY ST	018-5028-1036	LESSER DANIEL AND JANETTE
621 N EDDY ST	018-5028-1037	COOREMAN STEVE A
C47 N EDDY CT	040 5000 4000	NORTHEAST MEIGUROSTICOS
617 N EDDY ST	018-5028-1038	NORTHEAST NEIGHBORHOOD
		REVITALIZATION ORGANIZATION INC

615 N EDDY ST	018-5028-1039	
607 N EDDY ST	018-5028-1044	GORDON ELEANOR A
605 N EDDY ST	018-5028-1045	JACKSON SHARON
601 N EDDY ST	018-5028-1046	JACKSON SHARON
Unimproved Parcel	018-5030-1084	BAYSIDE LLC
Unimproved Parcel	018-5038-132201	701 NILES LLC
322 N EDDY ST	018-5039-1373	CARDINAL HEALTH CARE PROPERTIES LLC
Unimproved Parcel	018-5082-2851	NORTHEAST NEIGHBORHOOD
		REVITALIZATION ORGANIZATION INC
538 N EDDY ST	018-5082-2852	NORTHEAST NEIGHBORHOOD
		REVITALIZATION ORGANIZATION INC
534 N EDDY ST	018-5082-2853	NORTHEAST NEIGHBORHOOD
		REVITALIZATION ORGANIZATION INC
Unimproved Parcel	018-5082-2866	NORTHEAST NEIGHBORHOOD
		REVITALIZATION ORGANIZATION INC
Unimproved Parcel	018-5082-2880	MT OLIVE M B BAPTIST CHURCH
514 N EDDY ST	018-5082-2881	URBAN U PARTNERS LLC
510 N EDDY ST	018-5082-2882	VCC PROPERTIES LLC
Unimproved Parcel	018-5082-2894	247 INVESTMENTS LLC
432 N EDDY ST	018-5083-2906	HUNT GERALD P AND JESSICA L
428 N EDDY ST	018-5083-2908	MILLER JERRY
424 N EDDY ST	018-5083-2916	JADE REALTY MICHIANA LLC & 4TRON
		INVESTMENT LLC
422 N EDDY ST	018-5083-2920	NVNG LLC
418 N EDDY ST	018-5083-2924	DUBELYN CORPORATION
410 N EDDY ST	018-5083-2928	SLM MANAGEMENT LLC
408 N EDDY ST	018-5083-2932	LEE HARDY & ROSE M
1101 E MADISON ST	018-5083-2936	WALSH JAMES T JR TRUST & AUDREY M
		WALSH TRUST JAMES T WALSH JR TRUSTEE
		EACH TRUST HOLDS AN UNDIVIDED 1/2
		INTEREST AS TIC
334 N EDDY ST	018-5083-2944	DIPU PROPERTY LLC
1106 E CHALFANT ST	018-5084-2954	DORE PROPERTIES LLC
714 N EDDY ST	018-5084-2966	GOODSELL TIM & SUYEN
706 N EDDY ST	018-5084-2967	TIFFANY JOHN P
1102 E BISSELL ST	018-5084-2978	NORTHEAST NEIGHBORHOOD
		REVITALIZATION ORGANIZATION INC
610 N EDDY ST	018-5084-2990	PAPAGIANNIS MICHAEL
1283 E SOUTH BEND	018-5097-3423	HOUSING AUTHORITY
AVE		
Unimproved Parcel	018-5097-3441	MILLER JEANETTE & JOHN SHERRY
Unimproved Parcel	018-5102-357901	UNIVERSITY OF NOTRE DAME
•		

Unimproved Parcel	018-5102-3585	BUMBACA LEONARDO
1333 E HOWARD ST	018-5102-3590	HUIZAR LINO & MARICRUZ
1337 E HOWARD ST	018-5102-3591	NVNG LLC
300 S ST LOUIS BLVD	018-6002-0031	PARKVIEW ATRIUM OFFICE PLAZA LP
		24.53 % INT & LODDER DIETER W & MONIKA
		M TRUSTEE OF THE DIETER W & MONIKA M
		LODDER LIVING TRUST 75.47% INT
300 S ST LOUIS BLVD	018-6002-0031	PARKVIEW ATRIUM OFFICE PLAZA LP
		24.53 % INT & LODDER DIETER W & MONIKA
		M TRUSTEE OF THE DIETER W & MONIKA M
		LODDER LIVING TRUST 75.47% INT
Unimproved Parcel	018-6002-0043	SCHEFMEYER DONALD H
Unimproved Parcel	018-6002-0044	SCHEFMEYER DONALD H
Unimproved Parcel	018-6002-0045	SCHEFMEYER DONALD H
Unimproved Parcel	018-6002-0048	SCHEFMEYER DONALD H
1024 E QUIMBY ST	018-6006-0154	FRANTZ JERRY D & BEVERLY D
Unimproved Parcel	018-6006-016401	PREMIUM CAPITAL HOLDINGS INC
Unimproved Parcel	018-6006-016402	THE ROBERT HENRY CORP
Unimproved Parcel	018-6006-016403	ROBERT HENRY CORPORATION
404 S FRANCES ST	018-6008-0184	HENRY-WILLIAMS INC
420 S FRANCES ST	018-6008-0188	THE ROBERT HENRY CORPORATION
426 S FRANCES ST	018-6008-0189	ROBERT HENRY CORP
428 S FRANCES ST	018-6008-0190	THE ROBERT HENRY CORPORATION P.O.
		BOX 1407
432 S FRANCES ST	018-6008-0191	ROBERT HENRY CORP
921 LOUISE ST 1/2	018-6011-0269	RONNENBERG LLC
407 S EDDY ST	018-6013-0285	DLD REAL ESTATE LLC
Unimproved Parcel	018-6013-0286	HERRMAN THOMAS J AND KATHLEEN A
421 S EDDY ST	018-6013-028701	HERRMAN THOMAS J AND KATHLEEN A
425 S EDDY ST	018-6013-0292	HERRMAN THOMAS J AND KATHLEEN A
429 S EDDY ST	018-6013-0294	HERMANN THOMAS J AND KATHLEEN
435 S EDDY ST	018-6013-0299	HERRMAN THOMAS J AND KATHLEEN A
Unimproved Parcel	018-6013-0300	HERRMAN THOMAS J AND KATHLEEN A
Unimproved Parcel	018-6013-030001	HERRMAN THOMAS J AND KATHLEEN A
519 S EDDY ST	018-6013-0304	KELLEY ROBERT & DEBORAH AND KELLEY
		KATHRYN
509 S EDDY ST	018-6013-030401	KELLEY ROBERT & DEBORAH AND KELLEY
		KATHRYN
525 S EDDY ST	018-6013-0310	525 SOUTH EDDY LLC
Unimproved Parcel	018-6013-0311	525 SOUTH EDDY LLC
Unimproved Parcel	018-6013-0314	525 SOUTH EDDY LLC

533 S EDDY ST	018-6013-0315	ST JOSEPH VALLEY DETACHMENT MARINE
		CORP LEAGUE
Unimproved Parcel	018-6015-0327	WOOD CHRISTIAN L
Unimproved Parcel	018-6015-0328	WOOD CHRISTIAN L
Unimproved Parcel	018-6015-0329	WOOD CHRISTIAN L
1237 NORTHSIDE BLVD	018-6017-0396	MULBERRY HILL LLC
1303 E NORTHSIDE	018-6017-0402	URI INVESTMENTS LLC
BLVD		
1331 E NORTHSIDE	018-6020-0488	WOOD CHRISTIAN L
BLVD		
1345 E NORTHSIDE	018-6020-0498	ST. JOSEPH COUNTY BLDG. TRADES CNL
BLVD		
1345 E NORTHSIDE	018-6020-0499	ST. JOSEPH COUNTY BLDG. TRADES CNL
BLVD		
Unimproved Parcel	018-6020-0500	ST. JOS. COUNTY BLDG. TRADE COUNCIL
Unimproved Parcel	018-6020-0510	SOUTH BEND - MISHAWAKA BOARD OF
		REALTORS INC
1357 E NORTHSIDE	018-6020-0511	SO BEND MISHAWAKA BOARD OF REALTORS
BLVD		
1405 E NORTHSIDE	018-6021-0556	PARAMOUNT PROPERTIES INC
BLVD 111		
1301 CLOVER ST	018-6026-0703	RIVER ROCK INC
1305 CLOVER ST	018-6026-0704	RIVER ROCK INC
1313 CLOVER ST	018-6026-0706	RIVER ROCK INC
Unimproved Parcel	018-6026-0707	RIVER ROCK INC
1433 E NORTHSIDE	018-6026-0708	RIVER ROCK INC
BLVD		
1441 E NORTHSIDE	018-6026-0724	YOUNG & NURKOWSKI CPAS
BLVD		
1225 S TWYCKENHAM	018-6026-072801	HOUSING AUTHORITY OF THE CITY OF
DR		SOUTH BEND
2022 MISHAWAKA	018-6027-073301	ST JOSEPH COUNTY PUBLIC LIBRARY
AVE		SEE TRANSFER NOTES
2130 E MISHAWAKA	018-6032-0936	NATIONAL OIL & GAS INC
AVE		
2202 E MISHAWAKA	018-6032-0969	CATALDO MARIA ROSE IRREVOCABLE TRUST
AVE	040 6000 05=0	
2208 E MISHAWAKA	018-6032-0970	MISHAWAKA REALCO LLC
AVE	040 0000 0000	1
2210 E MISHAWAKA	018-6032-0971	NEW PARIS DEVELOPMENT COMPANY LLC
AVE	040 6022 6072	NEW PARIS REVELOPMENT COMPANY
2214 E MISHAWAKA	018-6032-0972	NEW PARIS DEVELOPMENT COMPANY LLC
AVE		

2216 E MISHAWAKA AVE	018-6032-097201	NEW PARIS DEVELOPMENT COMPANY LLC
2228 E MISHAWAKA AVE	018-6032-0973	CKD PROPERTIES LLC
2302 E MISHAWAKA AVE	018-6034-1031	JASON ADAM LLC
2310 E MISHAWAKA	018-6034-103101	JASON ADAM LLC
AVE		
2312 E MISHAWAKA AVE	018-6034-103102	JASON ADAM LLC
2316 E MISHAWAKA AVE	018-6034-103103	INDIANA LAND TRUST 6132
2402 E MISHAWAKA AVE	018-6034-1050	MATHEWS SUSAN K
2406 E MISHAWAKA AVE	018-6034-105101	HOOVER JAMES EARL AND DIANA J
2410 E MISHAWAKA	018-6034-1053	RIVER PARK GRACE CHURCH
AVE		INCORPORATED
2416 E MISHAWAKA AVE	018-6034-1054	RIVER PARK GRACE CHURCH INC
2502 E MISHAWAKA AVE	018-6034-1055	RF GOODCHILD
2508 E MISHAWAKA AVE	018-6034-1056	GOODCHILD ROD F
2512 E MISHAWAKA AVE	018-6034-1057	LONIELLO BRADLEY S
2516 E MISHAWAKA	018-6034-1058	PETERSON MICHAEL L TRUSTEE OF THE
AVE		MICHAEL L PETERSON REVOCABLE TRUST &
		LISA ANNE PETERSON TRUSTEE OF THE LISA
2528 E MISHAWAKA	018-6034-1072	ANNE PETERSON REVOCABLE TRUST AS TIC PALMER FUNERAL HOMES INC
AVE	018-0034-1072	FALIVIER FORERAL HOIVIES INC
2602 E MISHAWAKA AVE	018-6038-1181	CASKIE CAPITAL MANAGEMENT LLC
Unimproved Parcel	018-6038-1183	CASKIE CAPITAL MANAGEMENT LLC
2716 E MISHAWAKA AVE	018-6038-1208	CALET PARTNERSHIP
2714 E MISHAWAKA AVE	018-6038-1209	THYME OF GRACE LLC
2702 E MISHAWAKA AVE	018-6038-1210	EMRO MARKETING COMPANY
2720 E MISHAWAKA AVE	018-6038-1217	MATTSONS MEAT MASTERS LLC

2730 E MISHAWAKA	018-6038-1218	STOYANOV STOYAN
AVE	010 0030 1210	SEE TRANSFER NOTE
2802 E MISHAWAKA	018-6043-1405	HENDRICKSON SHARON LEE
AVE	010 0043 1403	TIENDRICKSON STIARON LLL
2810 E MISHAWAKA	018-6043-1406	HENDRICKSON SHARON LEE
AVE	010 0043 1400	TENDRICKSON STIARON ELL
2904 E MISHAWAKA	018-6043-1407	FAMILY PET HOLDING LLC
AVE	010 0043 1407	17.WHETTET HOLDING ELE
Unimproved Parcel	018-6043-1408	FAMILY PET HOLDING LLC
2910 E MISHAWAKA	018-6043-1409	FAMILY PET HOLDING LLC
AVE	010 0043 1403	17.WHETTET HOLDING ELE
Unimproved Parcel	018-6045-1457	FAMILY PET HOLDING LLC
2926 E MISHAWAKA	018-6045-1458	FLAGSTAR BANK FSB
AVE		
Unimproved Parcel	018-6045-145801	FLAGSTAR BANK FSB
Unimproved Parcel	018-6045-1471	NORTH CENTRAL DISTRICT MISSIONARY
		CHURCH INC C/O GOSPEL CENTER CHURCH
Unimproved Parcel	018-6045-1473	DOWNING MICHAEL J
3016 E MISHAWAKA	018-6045-1474	DOWNING MICHAEL
AVE		
3024 E MISHAWAKA	018-6045-148401	BID MICHIANA LLC
AVE		
3030 E MISHAWAKA	018-6045-148402	PROPERTIES OF VALUE LLC
AVE		
907 S 31ST ST	018-6045-148403	BID MICHIANA LLC
3502 E MISHAWAKA	018-6053-1758	ALKATTAN KAHLIL J
AVE		
3506 E MISHAWAKA	018-6053-1759	GREEN CITY II LLC
AVE		
Unimproved Parcel	018-6053-175901	GREEN CITY II LLC
3302 E MISHAWAKA	018-6054-1782	TIMOTHY WARREN & ASSOCIATES INC
AVE		
3306 E MISHAWAKA	018-6054-1784	PROPERTIES OF VALUE LLC
AVE		
3312 E MISHAWAKA	018-6054-1785	BARTSCHI PAUL E III & SARAH
AVE		
3314 E MISHAWAKA	018-6054-1795	W & A LLC
AVE		
3324 E MISHAWAKA	018-6054-179501	W & A LLC
AVE	040 6054 4665	
3410 E MISHAWAKA	018-6054-1807	SILL JOHN A
AVE		

3414 E MISHAWAKA AVE	018-6054-1819	WILDER LLOYD L & MARIA L
3418 E MISHAWAKA AVE	018-6054-1820	COLE JASON R
3422 E MISHAWAKA	018-6054-1821	NIEDBALSKI CHRIS
3102 E MISHAWAKA AVE	018-6057-1927	XARIS PROPERTIES LLC
3106 E MISHAWAKA	018-6057-1928	CHARLES S HAYES INC
3112 E MISHAWAKA AVE	018-6057-1929	SHERMAISTER MOSHE & OFFENBACH JOAB
3114 E MISHAWAKA AVE	018-6057-1939	SPLIT ENZ LLC
3118 E MISHAWAKA AVE	018-6057-1940	HOUGH HAROLD L
911 S 32ND ST	018-6057-1941	HOUGH HAROLD & KARI
3122 E MISHAWAKA AVE	018-6057-194101	LOVIN PROPERTIES LLC
3202 E MISHAWAKA AVE	018-6057-1951	POUYA PROPERTIES LLC
3206 E MISHAWAKA AVE	018-6057-1952	KAPITAN AL & SHIRLEY
912 S 32ND ST	018-6057-1953	GERICKE RANDY G
3210 E MISHAWAKA AVE 1	018-6057-1954	KOKOT DALE A & MARCIA A KOVAS-KOKOT
3214 E MISHAWAKA AVE	018-6057-1965	SIKORSKI TODD A
3222 E MISHAWAKA AVE	018-6057-1966	HULLINGER JAMES L AND JENNIFER H REVOCABLE LIVING TRUST
3514 E MISHAWAKA AVE	018-6058-1977	GATES DANIEL L JR
3518 E MISHAWAKA AVE	018-6058-1978	SCHMITT GEORGE V III AND ENID REV TRUST AND AS TRUSTEES SEE TRANSFER NOTE
3524 E MISHAWAKA AVE	018-6058-1979	WILSON DONNIS TOD AND KELLY
3604 E MISHAWAKA AVE	018-6058-1989	STACY JESSE & MARY
3606 E MISHAWAKA AVE	018-6058-1990	TEPE FURNITURE INC.

3610 E MISHAWAKA	018-6058-1991	OLSON TERRY SCOTT & RODGERS-OLSON
	010-0030-1991	
AVE		DEBRA L 1/2INT,& WROBLEWSKI CASIMIR
2010 F MICHANAVAVA	010 0000 2002	JEROME & CRYSTLE L 1/2INT AS TIC KENT MATTHEW E AND KATHERINE M
3616 E MISHAWAKA	018-6058-2002	KENT WATTHEW E AND KATHERINE W
AVE	040 6050 2002	LANADODNI DENINIC O FEDDADO IANIET
3618 E MISHAWAKA	018-6058-2003	LAMBORN DENNIS & FERRARO JANET
AVE	040 5050 0004	
3620 E MISHAWAKA	018-6058-2004	BOURTHOUMIEU JOHN
AVE		
3624 E MISHAWAKA	018-6058-2005	TMQ PROPERTIES LLC
AVE		
911 S LOGAN ST	018-6058-2006	JBS CUSTOM HOMES LLC
837 S IRONWOOD DR	018-6061-2089	IRONWOOD MISHAWAKA LLC
100		
2207 E MISHAWAKA	018-6061-2101	SOUTHLAND CORPORATION
AVE		
854 S 23RD ST	018-6062-2130	SOUTH BEND REAL ESTATE 4 LLC
2301 E MISHAWAKA	018-6062-2131	KAMBOJ INC
AVE		
Unimproved Parcel	018-6062-2145	ALLICO PROPERTY MANAGEMENT LLC
2323 E MISHAWAKA	018-6062-2147	ALLICO PROPERTY MANAGEMENT LLC
AVE		
2407 E MISHAWAKA	018-6063-2159	BUZALSKI RAYMOND E & JUDITH
AVE		
2411 E MISHAWAKA	018-6063-2160	DAVID A NUFER LLC
AVE		
Unimproved Parcel	018-6063-2174	MISHAWAKA FED SAV AND LOAN ASSO
2425 E MISHAWAKA	018-6063-2175	MISHAWAKA FED SAVINGS AND LOAN ASSN
AVE	010 0000 1170	
2501 E MISHAWAKA	018-6064-2189	RIVER PARK POST 303 THE AMERICAN
AVE	010 000 1 2203	LEGION INC
2515 E MISHAWAKA	018-6064-2202	CARRICO SUSAN TRUST AGREEMENT
AVE	010 000 1 2202	o, iii iii oo ooo, iii iii oo i , toneeliii eii
2517 E MISHAWAKA	018-6064-2203	BUDAGOV HANI & SHMUEL
AVE	120 000 / 2200	
2521 E MISHAWAKA	018-6064-2204	MILLER RONALD L & ELIZABETH A
AVE	310 000 r 2204	
846 S 26TH ST	018-6065-2216	846 CANDIDA ABRAHAMSON REVOCABLE
0-0 3 Z0111 31	010 0003 2210	TRUST 10/21/15
2601 E MISHAWAKA	018-6065-221601	KNAPP ANDREW H & LINDA R
AVE	310 0003 221001	MANIT ANDREW II & LINDA II
2605 E MISHAWAKA	018-6065-2217	LETTS KAREN
AVE	010 0003 2217	LET 13 MAILEN
AVL	_1	

2609 E MISHAWAKA	018-6065-2218	TADDEO HOLDINGS LLC
AVE		
2615 E MISHAWAKA AVE	018-6065-2230	MANTHAY MARK A
2621 E MISHAWAKA	018-6065-2231	FAMILY PET HOLDING LLC
AVE		SEE TRANSFER NOTE
845 S 27TH ST	018-6065-2232	FAMILY PET HOLDING LLC
		SEE TRANSFER NOTE
Unimproved Parcel	018-6065-2233	FAMILY PET HOLDING LLC
2622 5 1 116111111111	040 5055 0004	SEE TRANSFER NOTE
2623 E MISHAWAKA AVE	018-6065-2234	DADE PROPERTIES LLC
2701 E MISHAWAKA	018-6066-2247	TABARAK REAL ESTATE HOLDINGS AND
AVE 1		INVESTMENTS USA LLC
2705 E MISHAWAKA AVE	018-6066-2248	REYES MIZAEL
2709 E MISHAWAKA	018-6066-2249	HALL SANDRA ROLAND
AVE		
2713 E MISHAWAKA	018-6066-2261	MORGAN EARL K AND NANNIE L TRUSTEES
AVE		OF EARL K MORGAN & NANNIE L MORGAN
		FAMILY TRUST NOV 7 1996 LIFE ESTATE
2717 E MISHAWAKA AVE	018-6066-2262	SHANNON ROBERT P & JOSETTE M
845 S 28TH ST	018-6066-2263	PAJAKOWSKI AMY A
2721 E MISHAWAKA AVE	018-6066-2264	FETHEROLF G L & MARYELLEN
2801 E MISHAWAKA AVE	018-6067-2276	KAPITAN AL
2805 E MISHAWAKA AVE	018-6067-2277	GEAN KENNETH R
2809 E MISHAWAKA AVE	018-6067-2278	WJA PROPERTIES LLC
2813 E MISHAWAKA AVE	018-6067-2288	ROLAND-HALL SANDRA
845 S 29TH ST	018-6067-2289	TAJTELBAUM NAOMI
2819 E MISHAWAKA	018-6067-2290	LESSER DANIEL AND JANETTE
AVE		
2821 E MISHAWAKA	018-6067-2291	WEAVER CHARLES A
AVE		
2901 E MISHAWAKA	018-6067-2303	WEAVER PROPERTY SERVICES LLC BRIAN K
AVE 1		WEAVER
	1	

2905 E MISHAWAKA AVE	018-6067-2304	WEAVER PROPERTY SERVICES LLC
2911 E MISHAWAKA AVE	018-6067-2305	GERMANO NANCY M
2915 E MISHAWAKA	018-6084-2983	SOUTH BEND REAL ESTATE 2 LLC
AVE		*SPECIAL CORP WARRANTY
2919 E MISHAWAKA	018-6084-2984	DD & J PARTNERSHIP
AVE		
2921 E MISHAWAKA	018-6084-2985	DD & J PARTNERSHIP
AVE		
2923 E MISHAWAKA	018-6084-2986	DD & J PARTNERSHIP
AVE	018-6084-2988	DD 9 I DADTNEDCIUD
2925 E MISHAWAKA AVE	010-0004-2900	DD & J PARTNERSHIP
2929 E MISHAWAKA	018-6084-2990	RIVER PARK THEATER LLC
AVE	018 0084 2330	MIVER FARR THEATER ELC
3001 E MISHAWAKA	018-6084-2991	BENZUR MARK A
AVE		
3011 E MISHAWAKA	018-6084-2993	CASTOR LIQUIDATION LLC
AVE		
3007 E MISHAWAKA	018-6084-299301	CASTOR LIQUIDATION LLC
AVE		
3013 E MISHAWAKA	018-6084-2997	MYERS DAVID E & PAMELA S
AVE		
3015 E MISHAWAKA	018-6084-2999	MCGOWAN & MCGOWAN LLC
AVE Unimproved Parcel	018-6084-3000	MCGOWAN & MCGOWAN LLC
3023 1/2 E	018-6084-3000	EGENDOERFER KIM E
MISHAWAKA AVE	018-0084-3001	EGENDOERI ER KIIVI E
3031 E MISHAWAKA	018-6084-3003	EGENDOEFER KIM E
AVE 1	010 000 1 0000	
3101 E MISHAWAKA	018-6088-3123	ENGENDOERFER KIM
AVE		
3105 E MISHAWAKA	018-6088-3124	TROYER EMMETT K & CAROL L
AVE		
3109 E MISHAWAKA	018-6088-3125	EGENDOERFER KIM E SR AND REBECCA N
AVE		
3113 E MISHAWAKA	018-6088-3126	EGENDOERFER KIM E & EGENDOERFER
AVE	040,0000,0407	REBECCA N
3121 E MISHAWAKA	018-6088-3127	GLUECKERT JOHN C & MICHELLE C
AVE 3201 E MISHAWAKA	018-6089-3151	HAWKINS CLIFFORD J & SHARITA SCOTT
AVE	010-0003-3131	HAWKING CLIFFORD J & SHAKITA SCOTT
AVL		

3205 E MISHAWAKA AVE	018-6089-3152	WALKOWSKI CHRISTOPHER AND KRYSTAL
3209 E MISHAWAKA AVE	018-6089-3153	JULIES EYECARE INC
3213 E MISHAWAKA	018-6089-3154	TREW PALMER BEVERLY A REVOCABLE
AVE	010 0003 3134	TRUST AND AS TRUSTEE
3217 E MISHAWAKA	018-6089-3155	HUPP THOMAS J
AVE		
3221 E MISHAWAKA	018-6089-3156	DAVIS DAVID D & LUNSFORD DAVIS PATSY
AVE		
3301 E MISHAWAKA	018-6091-3211	GRAY ESTATES LLC
AVE		
3305 E MISHAWAKA	018-6091-3212	PUGH STEPHEN T
AVE		
3309 E MISHAWAKA	018-6091-3213	PUGH MICHAEL D. AND SHARON M.
AVE		
3313 E MISHAWAKA	018-6091-3214	SHILUE CATHERINE
AVE		
3317 E MISHAWAKA	018-6091-3215	COLT LARRY D & ELIZABETH J
AVE		
3323 E MISHAWAKA	018-6091-3216	WEAVER STEVEN E
AVE		
3401 E MISHAWAKA	018-6091-3217	BARAJAS ROBERT & DEBRA
AVE		
3405 E MISHAWAKA	018-6091-3218	SAYGER ALLEN W & JANEL
AVE		
3409 E MISHAWAKA	018-6091-3219	CRAIG ERIC A & GLORIA K
AVE		
3413 E MISHAWAKA	018-6091-3220	GARRETT ROBERT W. & VICKIE GARRETT
AVE		
3417 E MISHAWAKA	018-6091-3221	BRATTON LANNY O
AVE	040,0004,0002	TROVEL DAVID IANAEC
3421 E MISHAWAKA	018-6091-3222	TROXEL DAVID JAMES
3501 E MISHAWAKA	018-6096-3424	HAVEN STEDHANIE
AVE	010-0090-3424	HAYEN STEPHANIE
3507 E MISHAWAKA	018-6096-3425	JERZAK JENNY L
AVE	010-0030-3423	JENZAN JENNI E
3509 E MISHAWAKA	018-6096-3426	HOLM JAMES C
AVE	310 0030 3420	TIGEIVI 37 MVIEG C
3513 E MISHAWAKA	018-6096-3438	HOUSOUER NERLITA B
AVE	120 0000 0 100	
-	1	<u> </u>

3517 E MISHAWAKA	018-6096-3439	ANDREWS TODD
AVE 3523 E MISHAWAKA	018-6096-3440	KISH DONALD G & KIRSTEN W
AVE	018-0090-3440	SEE TRANSFER NOTE
3601 E MISHAWAKA	018-6097-3462	JOLLY MICHAEL F
AVE	010 0037 3102	JOEET WHEILINGET
3609 E MISHAWAKA	018-6097-3464	WILLIAMS CHRIS L & DIANA L
AVE		
845 S LOGAN ST	018-6097-3476	JOHN SHERRY & MILLER JANETTE (1/2EA %
		BURKHART ADVERTISING
3617 E MISHAWAKA	018-6097-3477	PROPERTIES OF VALUE LLC
AVE		
3623 E MISHAWAKA	018-6097-3479	OMA AND OPA LLC
AVE		
Unimproved Parcel	018-6116-4167	BRENAY JAMES A & PHYLLIS M
1117 E MISHAWAKA	018-6116-4169	BRENAY JAMES A & PHYLLIS M
AVE		
1107 E MISHAWAKA	018-6116-4171	B & A HOMES LLC
AVE		
Unimproved Parcel	018-6131-4651	BLOSS DEL & DARYL RE #1 LLC
2620 E MISHAWAKA	018-6137-4710	SURPLUS INSURANCE BROKERS AGENCY INC
AVE		
2626 E MISHAWAKA	018-6137-471001	NUFER DAVID A LLC
AVE		
1601 LINCOLN WAY E	018-7079-2870	HIGHFIELD JAMES R % NUNEMAKERS
Unimproved Parcel	018-7079-2871	HIGHFIELD JAMES R % NUNEMAKERS
Unimproved Parcel	018-7079-2872	LEFTA LLC
1615 LINCOLN WAY E	018-7079-2873	INDIANA UNIVERSITY TRUSTEES OF
Unimproved Parcel	018-7079-287301	HIGHFIELD JAMES R
Unimproved Parcel	018-7079-2875	INDIANA UNIVERSITY TRUSTEES OF
Unimproved Parcel	018-7079-2876	INDIANA UNIVERSITY TRUSTEES OF
Unimproved Parcel	018-7079-2877	INDIANA UNIVERSITY TRUSTEES OF
1631 LINCOLN WAY E	018-7079-2879	INDIANA UNIVERSITY TRUSTEES OF
1641 LINCOLN WAY E	018-7079-2882	INDIANA UNIVERSITY FOUNDATION INC
Unimproved Parcel	018-7079-2883	INDIANA UNIVERSITY FOUNDATION INC
1717 LINCOLN WAY E	018-7079-2884	INDIANA UNIVERSITY FOUNDATION INC
1721 LINCOLN WAY E	018-7079-288409	INDIANA UNIVERSITY FOUNDATION INC
	•	

Property Address	Parcel ID	Owner of Record
1605 N IRONWOOD DR	024-1001-0402	SPIRIT MASTER FUNDING VI LLC
1539 N IRONWOOD DR	024-1001-040301	REAL ESTATE FINANCIAL GROUP INC
1519 N IRONWOOD DR	024-1001-0404	MCDONALDS USA LLC (169/13)% KADA
		PARTNERSHIP
1501 N IRONWOOD DR	024-1001-040501	KAMM PROPERTIES SOUTH INC
1437 N IRONWOOD DR	024-1001-0406	SPRING MILL INVESTMENTS LLC
1420 ROSEMARY LN	024-1001-040601	VILLAGE TERRE LIMITED PATNERSHIP % PORTAGE REALTY
UNIMPROVED PARCEL	024-1001-0412	SMOGAR LOUIS E JR AND SMOGAR ROBERT F W/ LIFE ESTATE FOR SMOGAR ROBERT F
2109 EDISON RD	024-1001-0413	SMOGAR LOUIS E JR AND SMOGAR ROBERT F W/ LIFE ESTATE FOR SMOGAR ROBERT F
2123 EDISON RD	024-1001-0414	HEIDNER PROPERTIES INC
2123 EDISON RD	024-1001-0415	HEIDNER PROPERTIES INC
1421 N IRONWOOD DR	024-1001-041701	CASA MARIN LLC
UNIMPROVED PARCEL	024-1001-041901	CASA MARIN LLC
UNIMPROVED PARCEL	024-1001-0421	SMOGAR LOUIS E JR AND SMOGAR ROBERT F W/ LIFE ESTATE FOR SMOGAR ROBERT F
2022 SOUTH BEND AVE	024-1001-0422	TOTH ENTERPRISES LLC
2022 SOUTH BEND AVE	024-1001-042201	TOTH ENTERPRISES LLC
2028 SOUTH BEND AVE	024-1001-0424	WAS RICHARD JR
2046 SOUTH BEND AVE	024-1001-0425	DEV H12 LLC
2122 SOUTH BEND AVE	024-1001-0428	DEV 2122/28 SR 23 LLC
1701 N IRONWOOD DR	024-1001-0429	DEV 1701 IRONWOOD LLC
2128 SOUTH BEND AVE	024-1001-042901	DEV 2122/28 SR 23 LLV
1701 N IRONWOOD DR	024-1001-0430	DEV 1701 IRONWOOD LLC
UNIMPROVED PARCEL	024-1001-0431	DEV 1701 IRONWOOD LLC
2150 SOUTH BEND AVE	024-1001-0432	EMRO MARKETING COMPANY
1725 N IRONWOOD DR	024-1001-0433	DEV 1725 IRONWOOD LLC
1733 N IRONWOOD DR	024-1001-0434	CGC REALTY LLC
1639 N IRONWOOD DR	024-1002-0551	INDIANA LAND TRUST 1639/2011
1635 N IRONWOOD DR	024-1002-0552	1635 IRONWOOD LLC
2101 E IRONWOOD CIR	024-1002-0553	JINCO INC
2029 E IRONWOOD CIR	024-1002-0554	JINCO INC
2101 IRONWOOD CIR	024-1002-0555	JINCO INC
2004 E IRONWOOD CIR	024-1002-0556	FTC PROPERTIES LLC
2004 E IRONWOOD CIR	024-1002-0557	FTC PROPERTIES LLC
2004 E IRONWOOD CIR	024-1002-0558	FTC PROPERTIES LLC
2010 E IRONWOOD CIR	024-1002-0559	FTC PROPERTIES LLC
2018 E IRONWOOD CIR	024-1002-0560	LAKE COUNTY TRUST COMPANY TRUST NO 6297
2026 E IRONWOOD CIR	024-1002-0561	2026 IRONWOOD CIRCLE ASSOCIATES LLC
2104 E IRONWOOD CIR	024-1002-0562	SIERADZKI JAMES Z & CHRISTINE E
UNIMPROVED PARCEL	024-1002-0563	SPIRIT MASTER FUNDING VI LLC
2012 E IRONWOOD CIR	024-1002-0564	JOSI PROPERTIES LLC
1662 W TURTLE CREEK DR	024-1003-0565	UND PROPERTY OWNER LLC

1841 SOUTH BEND AVE	024-1003-056601	FORTUNE WORLD INC
1733 SOUTH BEND AVE	024-1003-050601	OUYANG WEI
1801 SOUTH BEND AVE	024-1003-056603	FORTUNE WORLD INC
		HAYES CHARLES S INC
1735 SOUTH BEND AVE	024-1003-056604	
1717 SOUTH BEND AVE	024-1003-0567	BOTH FEET LLC
1723 SOUTH BEND AVE	024-1003-0569	FORTUNE WORLD INC
1707 SOUTH BEND AVE	024-1008-0619	WITT DAVID A
UNIMPROVED PARCEL	024-1008-0620	WITT DAVID A
1711 SOUTH BEND AVE	024-1008-0621	WITT DAVID A
1711 SOUTH BEND AVE	024-1008-0622	WITT DAVID A
1903 EDISON RD	024-1008-0630	MULDOON JOHN F
1919 EDISON RD	024-1008-0631	HAMEL TRAVIS J
1424 HARRINGTON DR	024-1008-0632	LUTZ DAVID W AND AMELIA A O
UNIMPROVED PARCEL	024-1008-0633	LUTZ DAVID W AND AMELIA A O
UNIMPROVED PARCEL	024-1008-063301	RADOMSKI JAMES AND BRANDY
1516 HARRINGTON DR	024-1008-0634	RADOMSKI JAMES AND BRANDY
1522 HARRINGTON DR	024-1008-0635	JOHNSON DAVID R
1530 HARRINGTON DR	024-1008-0636	JONES JANET
1555 ROSEMARY LN	024-1008-0637	SONG QIYANG
1517 ROSEMARY LN	024-1008-0638	MUNDY MARGARET AND JAMES
1515 ROSEMARY LN	024-1008-0639	RIDGES JACKIE
1423 ROSEMARY LN	024-1008-0640	ROBINET PEDRO G
1415 ROSEMARY LN	024-1008-0641	VARGA JOSEPH PATRICK-
1937 EDISON RD	024-1008-0642	PLUNKETT JAMES R & DIANE M
2007 EDISON RD	024-1008-0643	JAMES ANDREA L
2025 EDISON RD	024-1008-0644	TGM PROPERTIES LLC
1952 CHARLES ST	024-1008-0645	OUYANG WEI
1944 CHARLES ST	024-1008-0647	MUNDT LEO N & MARY ELLEN
1932 CHARLES ST	024-1008-0648	CERVANTES VINCENTE T & ANNA M
1932 CHARLES ST	024-1008-0649	CERVANTES VICENTE T & ANNA M
1920 CHARLES ST	024-1008-0650	LEWIS TOBIN KNAPP AND SUZANNE BRAY
1740 SOUTH BEND AVE	024-1008-0654	BEACH HOUSE LLC
1820 SOUTH BEND AVE	024-1008-0655	BTW HOLDINGS LLC
1818 SOUTH BEND AVE	024-1008-0656	BTW HOLDINGS LLC
UNIMPROVED PARCEL	024-1008-0657	BTW HOLDINGS LLC
1902 SOUTH BEND AVE		
	024-1008-0658	BTW HOLDINGS LLC
1904 SOUTH BEND AVE	024-1008-0659	STATE OF INDIANA
UNIMPROVED PARCEL	024-1008-0660	STATE OF INDIANA
UNIMPROVED PARCEL	024-1008-0661	STATE OF INDIANA
UNIMPROVED PARCEL	024-1008-066101	WAS RICHARD JR
UNIMPROVED PARCEL	024-1008-0662	STATE OF INDIANA
1939 CHARLES ST	024-1008-0663	FTC PROPERTIES LLC
1939 CHARLES ST	024-1008-0664	FTC PROPERTIES LLC
1947 CHARLES ST	024-1008-0665	FCT PROPERTIES LLC
2007 SOUTH BEND AVE	024-1106-539710	SALVATION ARMY
1801 N IRISH WAY	024-1106-539712	IRISH WAY LLC
UNIMPROVED PARCEL	024-1106-539714	SALVATION ARMY

Appendix D – DEVELOPMENT AREA PLAN DOCUMENTS

The following plans cover all or some of the River East Development Area and provide further details on the activities, goals, and objectives within it:

CITYWIDE PLANS

- <u>Bike South Bend 2010-12 Plan</u> (2010)
- South Bend Comprehensive Plan (City Plan) (2006)
- Housing and Community Development Plan (2009)

NEIGHBORHOOD PLANS

- East Bank Village Master Plan Phase 1 (2008)
- Howard Park Neighborhood Plan (2012)

COMMERCIAL CORRIDOR PLANS

• Mishawaka Avenue Streetscape Beautification Plan (2008)

VENUES, PARKS & ARTS PLANS

• Riverfront Parks & Trails Conceptual Framework (View Riverfront Parks & Trails Page) (2016)