RESOLUTION NO. -2019

A RESOLUTION OF THE BOARD OF PUBLIC WORKS OF THE CITY OF SOUTH BEND AUTHORIZING STAFF TO EFFECTUATE THE ACQUISITION OF CERTAIN REAL PROPERTY

WHEREAS, Ind. Code 32-24-1 establishes certain statutory procedures for the acquisition by a municipality of property for public use; and

WHEREAS, the City of South Bend, Indiana, Board of Public Works (the "Board") is empowered to carry out the acquisition of property pursuant to Ind. Code §§ 32-24-1-3(a) and 36-9-6-4, and, pursuant to Ind. Code § 36-9-6-3, has custody of and may maintain all real and personal property of the City of South Bend (the "City"); and

WHEREAS, the City of South Bend Board of Parks Commissioners, pursuant to its resolution number 0005-2017, adopted a framework for the renovation of Seitz Park, which includes improvements to the existing East Bank Trail and River Walk (the "Project"); and

WHEREAS, the City's property rights to portions of the East Bank Trail and River Walk are comprised of easements; and

WHEREAS, in furtherance of the Project, specifically to construct the improvements and maintain the trails for the continued use and benefit of the public, and to protect the City's river front for the enjoyment of future generations, the City has determined that it is in the best interest of the public for the City to acquire the parcels of property constituting the unowned portions of the East Bank Trail and River Walk from the property owners (the "Properties"), which Properties are more specifically set forth on Exhibit A; and

WHEREAS, the Board desires to authorize City staff to perform certain actions on the Board's behalf to carry out its acquisition of the Properties.

NOW, THEREFORE, BE IT RESOLVED BY THE BOARD OF PUBLIC WORKS OF THE CITY OF SOUTH BEND AS FOLLOWS:

- 1. The Board affirms its approval of the acquisition of the Properties in furtherance of the Project and to protect the City's river front.
- 2. The Board authorizes David Relos of the City's Department of Community Investment to act on behalf of the Board to distribute payment, accept and present for recordation deeds for the Properties, and execute on the Board's behalf any action that may be required to carry out the purposes of this Resolution.
 - 3. This Resolution will be in full force and effect upon its adoption.

[Signature page follows.]

ADOPTED at a meeting of the Board of Public Works of the City of South Bend, Indiana, held on March 12, 2019, at 1308 County-City Building, 227 West Jefferson Boulevard, South Bend, Indiana 46601.

Linda Martin, Clerk	
ATTEST:	
	Laura O'Sullivan, Member
	Elizabeth Maradik, Member
	Suzanna Fritzberg, Member
	Therese Dorau, Member
	Gary Gilot, President
	BOARD OF PUBLIC WORKS
	CITY OF SOUTH BEND

EXHIBIT A

Properties

(Survey land labeled as EXHIBT B on following 11 pages)

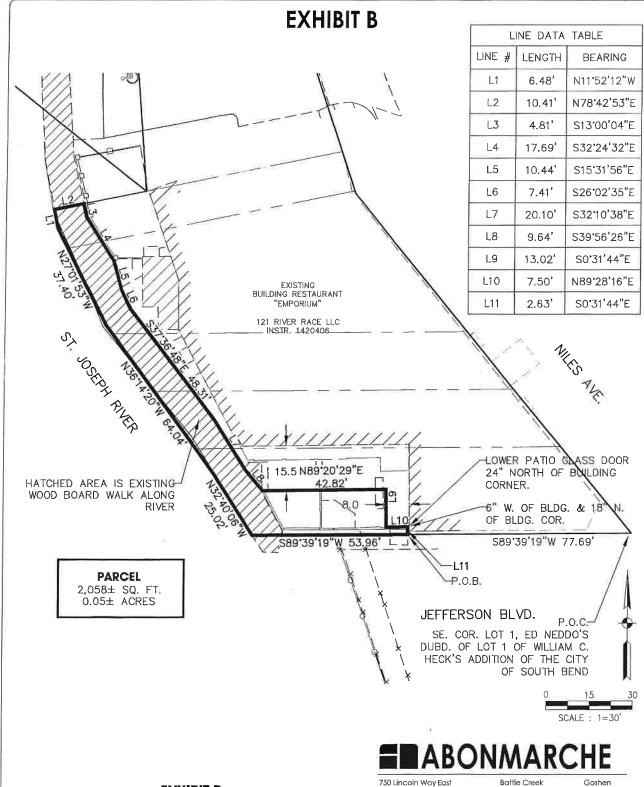


EXHIBIT B

PART OF THE NORTHEAST QUARTER OF SECTION 12, TOWNSHIP 37 NORTH, RANGE 2 EAST, CITY OF SOUTH BEND, PORTAGE TOWNSHIP, ST. JOSEPH COUNTY, INDIANA

750 Lincoln Way East South Bend, IN, 46601 T 574.232.8700 F 574.251,4440 abonmarche.com

Benton Harbor Manistee South Haven

Goshen Hobart Lafayetle South Bend

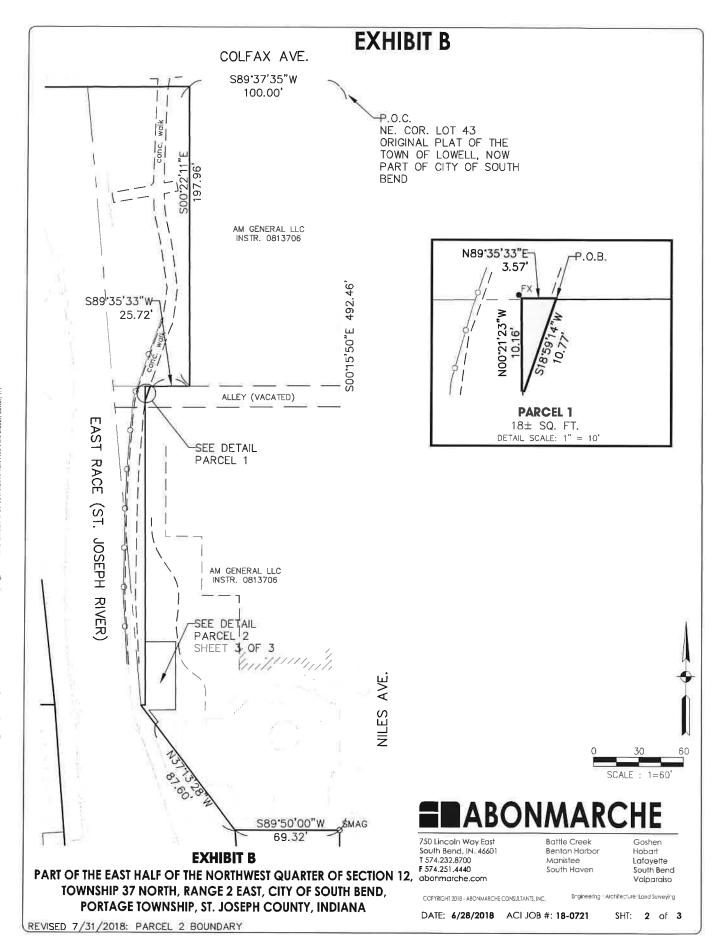
COPYRIGHT 2018 - ABONMARCHE CONSULTANTS, INC.

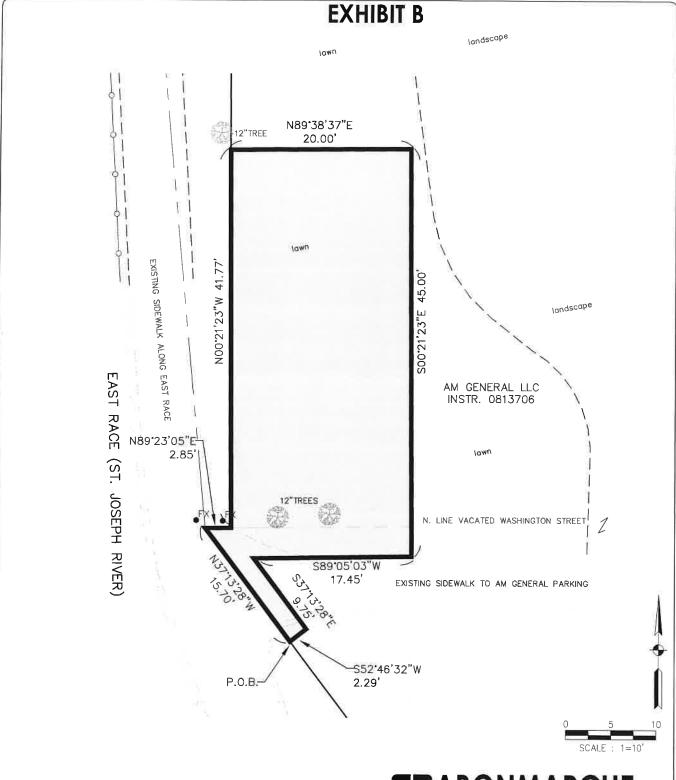
Engineering - Architecture - Land Surveying

DATE: 6/26/2018 ACI JOB #: 18-0721

SHT: 2 of 2

REVISED F0/17/2018: REVISED ACREAGE 0.061 TO 0.051 ACRES





PARCEL 2 - 932± SQ. FT.

PART OF THE EAST HALF OF THE NORTHWEST QUARTER OF SECTION 12, abontmarche.com TOWNSHIP 37 NORTH, RANGE 2 EAST, CITY OF SOUTH BEND, PORTAGE TOWNSHIP, ST. JOSEPH COUNTY, INDIANA

REVISED 7/31/2018: PARCEL 2 BOUNDARY

ABONMARCHE

750 Lincoln Way East South Bend, IN: 46601 T 574-232.8700 F 574.251.4440

Baltle Creek Benton Harbor Manistee South Haven

Hobart Lafayette South Bend Valparaiso

COPYRIGHT 2018 - ABONMARCHE CONSULTANTS, INC.

Engineering | Architecture | Land Surveying

DATE: 6/28/2018 ACI JOB #: 18-0721

SHT: 3 of 3

EXHIBIT B - $57\pm$ SQ. FT. PART OF LOT 2 OF EAST BANK TOWNHOMES MINOR SUBDIVISON

750 Lincoln Way East South Bend, IN: 46601 T 574.232.8700 F 574.251.4440 abonmarche.com Battle Creek Benton Harbor Manistee South Haven

Goshen Hobart Lafayette Scuth Bend Valparaiso

COPYRIGHT 2018 - ABONMAPCHE CONSULTANTS INC

Engineering | Architecture | Lano Surveying

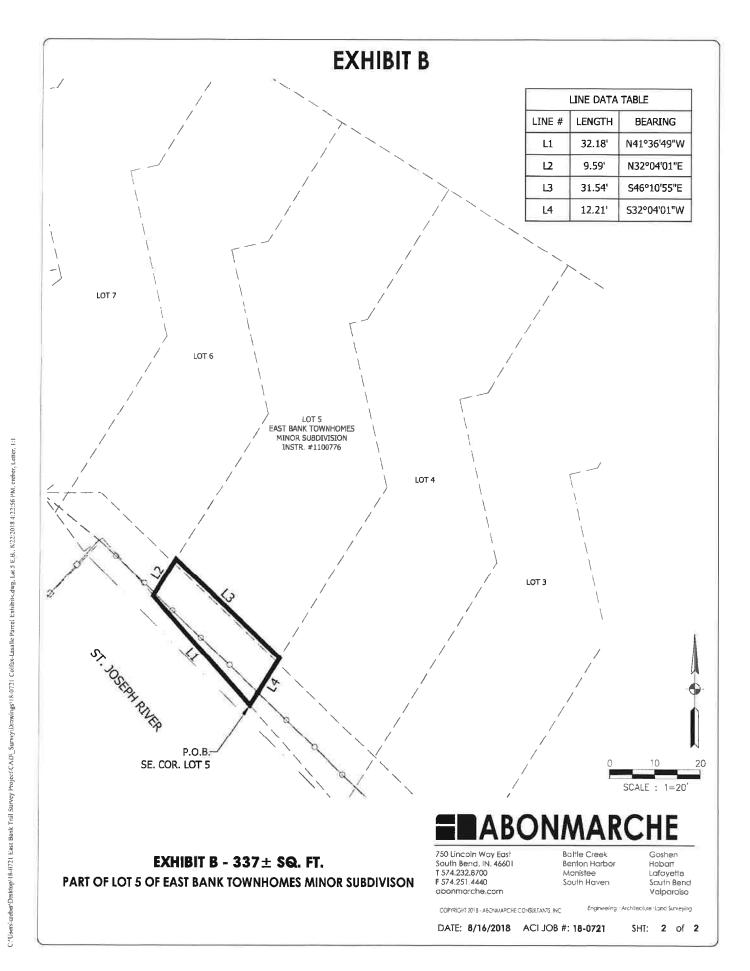
DATE: 8/16/2018 ACI JOB #: 18-0721

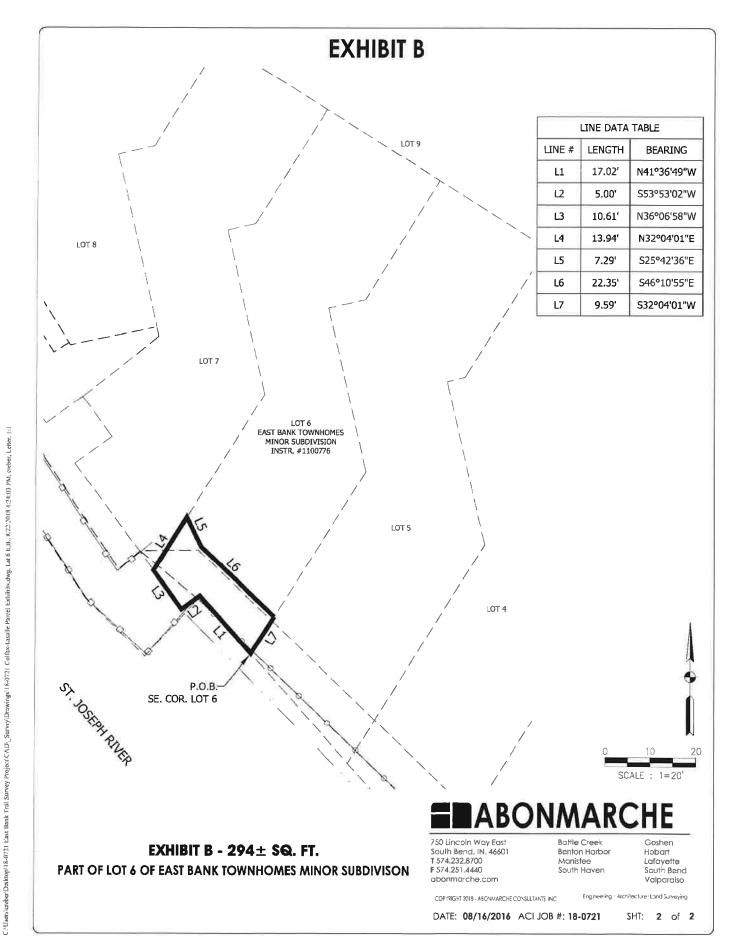
DATE: 8/16/2018 ACI JOB #: 18-0721

SHT: 2 of 2

Lasalle Parcel Exhibits, dwg, Lot 3 E.B., 8/22/2018 4/20/48 PM, creber, Letter, 1:1

C: Users'arder/Dsktop'18-0721 East Bank Trail Survey Project'C AD'_Survey/Drawings'18-0721 Colfav-Lasale Parcel Exhibits. day E.B., x2223018 4-21:54 PM, creber, Letter, 1:1

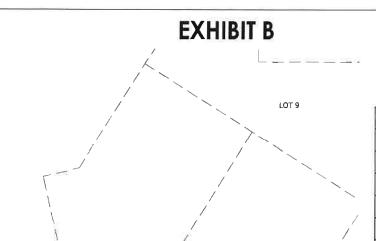






C: User-Secher Desktop: 18-0721 East Bank Trail Survey Project/CAD_Survey/Drawings 18-0721 Colfas-Lasalle Parcel Exhibits-dag. Lot 7 E.B., 8:222018 4:26521 PM. creber, Letter. 1:1

LOT 8



LINE DATA TABLE			
LINE #	LENGTH	BEARING	
L1	29.39	N36°06'58"W	
L2	10.00'	N53°53'02"E	
L3	11.00'	N36°06'58"W	
L4	4.10'	N51°43'29"E	
L5	35.38'	S34°14'56"E	
L6	13.94'	S32°04'01"W	

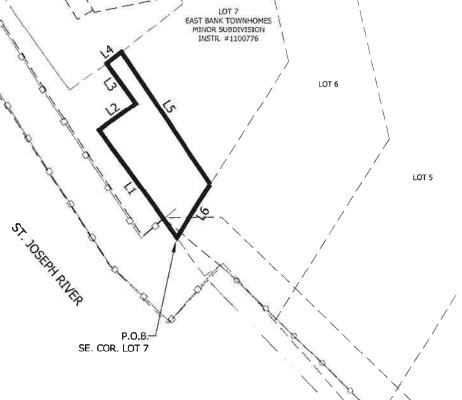




EXHIBIT B - 400 ± SQ. FT.PART OF LOT 7 OF EAST BANK TOWNHOMES MINOR SUBDIVISON

EABONMARCHE

750 Lincoln Way East South Bend, IN. 46601 T 574.232.8700 F 574.251.4440 abonmarche.com Battle Creek Benton Harbor Manistee South Haven

Goshen Hobart Lafayette Scuth Bend Valparaiso

COPYRIGHT 2018 - ABONMARCHE CONSULTANTS, INC.

Engineering | Architecture Land Surveying

DATE: 8/16/2018 ACI JOB #: 18-0721

EXHIBIT B

LINE DATA TABLE		
LINE #	LENGTH	BEARING
L1	20.61'	N36°06'58"W
L2	80.88'	N33°19'00"W
L3	7.00'	N0°07'56"W
L4	30.12'	N89°52'04"E
L5	34.49'	S0°27'02"E
L6	56.22'	S31°42'28"E
L7	6.27'	N58°17'32"E
L8	4.65'	S34°14′56″E
L9	4.10'	S51°43'29"W
L10	10.00'	S53°53'02"W

1,435 \pm SQ. FT. PART OF LOT 8 OF EAST BANK TOWNHOMES MINOR SUBDIVISON

P.O.B. THE MOST

LOT 8

SOUTHERLY COR.

EDABONMARCHE

750 Lincoln Way East South Bend, IN. 46601 T 574.232.8700 F 574.251.4440 abonmarche.com

LOT 6

Battle Creek Benton Harbor Manistee South Haven Goshen Hobart Lafayette Scuth Bend Valparaiso

SCALE : 1=20

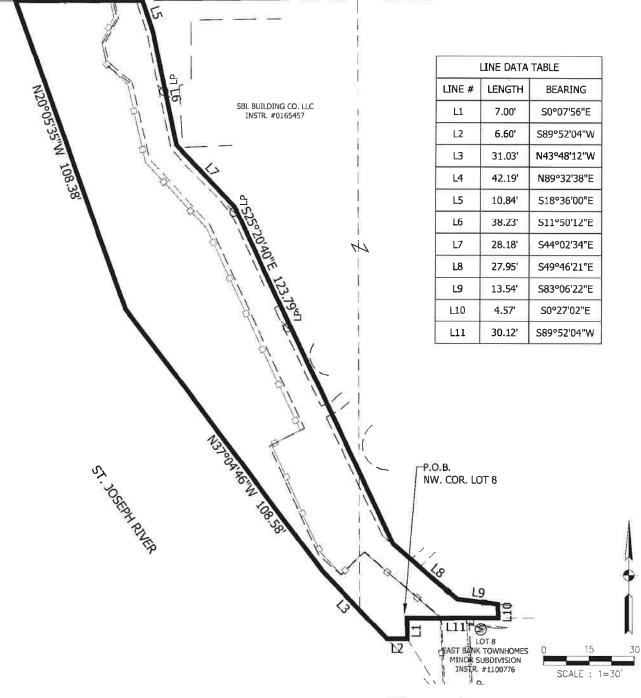
COPYRIGHT 2018 - ABONWAPCHE CONSULTANTS INC.

Engineering | Architecture Land Surveying

DATE: 8/20/2018 ACI JOB #: 18-0721



LASALLE ST. (82.5' R/W)



0.20 \pm ACRES (8,603 \pm SQ. FT.)
PART OF WARRANTY DEED #0165457 OWNED BY SBL BUILDING CO., LLC

EDABONMARCHE

750 Lincoln Way East South Bend, IN, 46601 T 574,232,8700 F 574,251,4440 abonmarche.com

Battle Creek Benton Harbor Manistee South Haven Goshen Habart Lafayette Scuth Bend Valparaiso

COPYRIGHT 2018 - ABGNAVARCHE CONSULTANTS, INC.

Engineering "Architecture Lana Surveying

DATE: 7/24/2018 ACI JOB #: 18-0721